Dawn/VIR Visual and InfraRed Mapping Spectrometer

VIR STANDARD DATA PRODUCTS AND ARCHIVE VOLUME SOFTWARE INTERFACE SPECIFICATION

(VIR Archive Product and Volume SIS)

Version 1.13 January 23, 2019

Maria Teresa Capria,

INAF - IAPS, Area Ricerca Tor Vergata, Via del Fosso del Cavaliere, 100, 00133 Rome, ITALY

and

S. Joy

Dawn Science Center University of California, Los Angeles Los Angeles, CA 90095-1567

Dawn/VIR Visual and InfraRed Mapping Spectrometer

VIR STANDARD DATA PRODUCTS ARCHIVE VOLUMES SOFTWARE INTERFACE SPECIFICATION (VIR Archive Volumes SIS) Version 1.13

January 23, 2019

Approved:		
	Maria Cristina De Sanctis Experiment Team Lead	Date
	Steven P. Joy Dawn Science Center Manager	 Date
	Christopher T. Russell Dawn Principal Investigator	<u> </u>
	Michael F. A'Hearn PDS Lead Node (SBN) Manager	 Date

Table of Contents

1.	INTRODUCTION	5
	1.1 Distribution List	5
	1.2 Document Change Log	5
	1.3 TBD Items	6
	1.4 Acronyms and Abbreviations	6
	1.5 Glossary	7
	1.6 Dawn Mission Overview	7
	1.7 Content Overview	9
	1.8 Scope	
	1.9 Relationship to Other Dawn Archives	
	1.10 Applicable Documents	9
	1.11 Audience	
2.	VIR Instrument Description	11
	2.1 Science Objectives	11
	2.2 Detectors	
	2.3 Electronics	
	2.3.1 Proximity Electronics	12
	2.3.2 Main Electronics	
	2.4 Operational Modes	
	2.5 Ground calibration	14
	Data Set Overview	
	3.1 Data Sets	16
	3.2 Level-0 Data Flow	16
	3.3 Data Processing	17
	3.3.1 EDR (Level 1a) Data Processing and Production	
	3.3.2 RDR (Level 1b) Data Processing and Production	
	3.4 Data Flow	
	3.5 Data Release Schedule*	
4 .	Archive Volumes	22
	4.1 Volume Format	
	4.2 Volume Labeling and Identification	22
	4.3 Data Validation	
	4.3.1 Instrument Team Validation	
	4.3.2 Science Team Validation	22
	4.3.3 PDS Peer Review	
	Archive Volume Contents	
	5.1 Root Directory Contents	
	5.2 INDEX Directory Contents	
	5.3 CATALOG Directory Contents	
	5.4 CALIB Directory Contents	
	5.5 DOCUMENT Directory Contents	
	5.6 DATA Directory	
	5.6.1 File Naming Conventions	27

5.6.2 Data Organization and Sub-directories	27
5.6.3 Required Files	
5.7 GEOMETRY Directory Contents	
5.8 BROWSE Directory	
6 . Data Format Descriptions	
6.1.1 VIR data File Structure	
6.1.2 VIR EDR data File Structure	29
6.1.2.1 Table structure	32
6.1.3 VIR RDR Data File Structure	34
6.2 VIR Labels description	35
6.2.1 VIR Local keywords	41
Appendix A. Sample PDS Labels	42
Data Product Labels: EDR data	42
Data Product Labels: RDR data	53
Index Table Label	61
Example Document Label	63
Appendix B. Support staff and cognizant personnel	66
Appendix C. Software that can be used to work with the data	67
Visualization of the VIR gubes	67

1. INTRODUCTION

This document describes the contents and types of archive volumes belonging to all of the VIR NASA level 1 (CODMAC levels 2 and 3) data sets. This includes detailed descriptions of the data formats to allow users to read the data products.

1.1 Distribution List

Table 1. Distribution List

Distribution List		
Name Email		
M. C. De Sanctis	mariacristina.desanctis@iaps.inaf.it	
M. A'Hearn	ma@astro.umd.edu	
S. Joy	sjoy@igpp.ucla.edu	
J. Mafi	jmafi@igpp.ucla.edu	
C. Raymond	carol.raymond@jpl.nasa.gov	
C. Russell	ctrussell@igpp.ucla.edu	

1.2 Document Change Log

Table 2. Document Change Log

Document Change History			
Change	Date	Affected Portions	
Boilerplate Draft	11/02/2007	All	
Updated boilerplate, Inserted VIR label information and INDEX file description	11/21/2008	All	
First draft	2/3/2009	All	
Second draft	12/2011	Includes description of updated EDR qube format	
Version 1.2	4/2011	Includes description of updated EDR (ISIS3-compliant) label	
Version 1.3	6/2011	Updated description of labels and data formats	
Version 1.4	10/2011	Updated	
Version 1.5	08/2012	Updated following review held in May, 2012	
Version 1.6	10/2012	Updated following review held in September, 2012	
Version 1.7	11/2013	Update for Vesta data archive	
Version 1.8	02/2014	Updated following Vesta peer review	
Version 1.9	01/2016	Updated following Ceres Approach/Survey peer review	
Version 1.10	09/2016	Ceres HAMO peer review updates	
Version 1.11	03/2017	Updated 3-micron region calibration	

Document Change History		
Change Date Affected Portions		Affected Portions
		description
Version 1.12	02/08/2018	Minor edits following Ceres LAMO/XMO1/XMO2 peer review
Version 1.13	01/23/2019	Section 5.4, Table 11

1.3 TBD Items

Table 3. TBD Items

TBD Items			
Item	Section	Pages	

1.4 Acronyms and Abbreviations

Table 4. Acronyms and Abbreviations

Acronyms and Abbreviations		
Acronym	Definition	
ASCII	American Standard Code for Information Interchange	
CCD	Charge-Coupled Device	
CDROM	Compact Disc, Read Only Memory	
CODMAC	Committee on Data Management and Computation	
DSC	Dawn Science Center	
DSDb	Dawn Science Database	
DVD	Digital Versatile Disc	
EDR	Experiment Data Record	
EGSE	Electrical Ground Supporting Equipment	
FC	Framing Camera(s)	
FLTOPS	JPL Multi-mission Flight Operations	
Gb	Gigabit(s)	
GB	Gigabyte(s)	
GRaND	Gamma Ray and Neutron Detector	
HAMO	High Altitude Mapping Orbit	
HK	HouseKeeping	
ISIS	Integrated Software for Imaging Spectrometers	
ISO	International Standards Organization	
JPL	Jet Propulsion Laboratory	
LAMO	Low Altitude Mapping Orbit	
NASA	National Aeronautics and Space Administration	
NSSDC	National Space Science Data Center	
PDB	Project Database	
PDS	Planetary Data System	

Acronyms and Abbreviations		
Acronym	Definition	
RDR	Reduced Data Record	
RMOC	Remote Mission Operations Center	
SAMO	Survey Altitude Mapping Orbit	
SBN	Small Bodies Node	
SCET	SpaceCraft Elapsed Time	
ST	Science Team	
SIS	Software Interface Specification	
TBD	To Be Determined	
UCLA	University of California, Los Angeles	
UTC	Coordinated Universal Time	
VIR	Visual and Infrared Mapping Spectrometer	

1.5 Glossary

- **Archive** An archive consists of one or more Data Sets along with all the documentation and ancillary information needed to understand and use the data. An archive is a logical construct independent of the medium on which it is stored.
- Archive Volume A collection of files formatted according to the PDS Archive Volume standards.

 This collection may be electronic or stored on a PDS approved physical media such as DVD or CDROM.
- **Archive Volume Set** A collection of one or more Archive Volumes used to store a single Data Set or collection of related Data Sets.
- Catalog Information High-level descriptive information about a Data Set (e.g., mission description, spacecraft description, instrument description), expressed in Object Description Language (ODL), which is suitable for loading into a PDS catalog.
- **Data Product** A labeled grouping of data resulting from a scientific observation, usually stored in one file. A product label identifies, describes, and defines the structure of the data. An example of a Data Product is a planetary image, a spectral table, or a time series table.
- **Data Set** A Data Set is a collection of Data Products from a single instrument that have a common data processing level, together with supporting documentation and ancillary files.
- **Standard Data Product** A Data Product generated in a predefined way using well-understood procedures, processed in "pipeline" fashion. Data Products that are generated in a non-standard way are sometimes called *special Data Products*.

1.6 Dawn Mission Overview

The Dawn mission studied two main belt asteroids, Vesta and Ceres. Both bodies are believed to have accreted early in the history of the solar system. They have been selected because while they can speak to conditions and processes early in the formation of the solar system, they developed into two characteristically different bodies. Vesta is a dry differentiated body with a surface showing signs of resurfacing. Ceres has a primitive surface containing water-bearing minerals and may possess a weak atmosphere. By studying both these bodies, the Dawn mission was designed compare the different evolutionary path each took as well as characterize conditions of the early solar system.

To carry out its scientific mission, the Dawn spacecraft carried three science instruments. These

instruments were: a visible camera (FC), a visible and infrared mapping spectrometer (VIR), and a gamma ray and neutron spectrometer (GRaND). In addition to these instruments, radiometric and optical navigation data provided data relating to the gravity field and thus bulk properties and internal structure of the two bodies (GSE).

The Dawn spacecraft was launched on September 27, 2007 on a Delta II 2925-9.5 Heavy from Cape Canaveral Air Force Station. Using its ion propulsion subsystem Dawn departed for Vesta, flying by Mars in February 2009. The spacecraft arrived at Vesta on July 16, 2011, performed its orbital operations there, and departing on September 5, 2012. Dawn arrived at Ceres on March 5, 2015, where Dawn orbited until the end of the baseline mission (Figure 1). The Dawn extended mission began July 1, 2016, with the spacecraft continuing its orbital operations at Ceres.

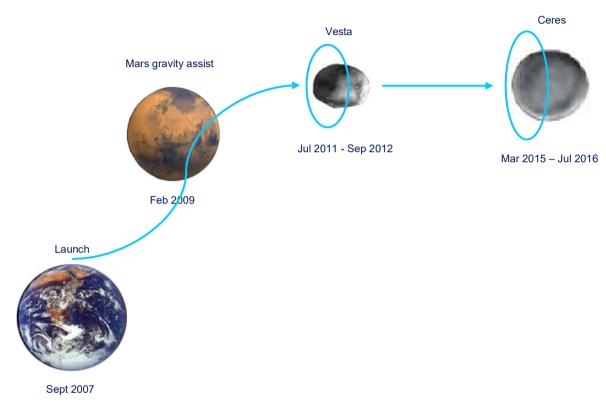


Figure 1. Overview of Dawn mission.

Dawn was an asteroid mapping mission. Each asteroid encounter was sub-divided into three mapping phases, each at different altitudes, and each with different science objectives and primary experiments. Shortly after orbit capture the spacecraft entered a survey altitude mapping orbit where the VIR instrument was primary. This phase was relatively short, lasting for only 6-7 orbits. Global spectroscopy data and low resolution global image mosaics were acquired during these phases at each asteroid. After survey, the spacecraft was maneuvered into a high altitude mapping orbit (HAMO) where the FC instrument was primary. Medium resolution global stereo imaging was performed at this altitude (950 km Vesta, 1950 km Ceres) while local high resolution spectroscopy data was acquired. Finally, the spacecraft proceeded to the low altitude mapping orbit (LAMO) where the GRaND and gravity experiments collected their prime data and additional,

local, high resolution imaging and spectroscopy data were acquired. On asteroid approach, all of the instruments performed in-flight calibrations and acquired data that were used to characterize the hazards of the near asteroid environment (dust) and search for moons.

1.7 Content Overview

Chapter 2 describes the VIR instrument, including its primary science objectives, detectors, electronics, optics, and operation.

Chapter 3 describes the data sets, data volume, data processing and production, data flow, and scientific data validation.

Chapter 4 describes the archive volume generation, volume naming conventions, production, and PDS peer review.

Chapter 5 describes the PDS archive volume structure, the contents of each directory, and the various file naming conventions.

Chapter 6 describes the format of the EDR and RDR data files

Appendix A provides example PDS labels for the data files, index and geometry tables, and an example document label.

Appendix B lists the support staff and cognizant personnel associated with the archive generation and validation.

Appendix C lists the software that can be used to access and visualize the VIR data.

1.8 Scope

This specification applies to all archive volumes containing VIR data products for the duration of its mission.

1.9 Relationship to Other Dawn Archives

This document primarily describes the VIR L-1A (EDR) and L-1B (RDR) archives. The VIR team has also produced a L-2 (DDR) global mosaics volume for Vesta, and plans a similar volume for Ceres.

1.10 Applicable Documents

Planetary Science Data Dictionary Document, November 12, 2009, Planetary Data System, JPL D-7116, Rev. E

Planetary Data System Standards Reference, February 27, 2009, Version 3.8. JPL D-7669, Part 2.

Planetary Data System Archive Preparation Guide, June 4, 2008, Version 1.3. JPL D-31224.

Dawn Science Data Management Plan, March, XX, 2007, DAWN-31-4032, JPL D-25901, Rev. A.

Dawn Mission to Vesta and Ceres, C.T. Russell, F. Capaccioni, A. Coradini, M.C. De Sanctis, W.C. Feldman and 11 others, Earth, Moon and Planets 101, 65-91, 2007.

The VIR spectrometer, M.C. De Sanctis et al., Space Sci Rev DOI 10.1007/s11214-010-9668-5

DAWN VIR Calibration Document, G. Filacchione, E. Ammannito, Version 2.1, November 2013

1.11 Audience

This specification is useful to those who wish to understand the format and content of the VIR PDS data product archive collection. Typically, these individuals would be scientists, data analysts, or software engineers.

2. VIR Instrument Description

VIR is an imaging spectrometer having moderate spectral resolution that combines two data channels in one instrument. The two data channels, Visible (spectral range 0.25-1 micron) and Infrared (spectral range 0.95-5 micron), are committed to spectral mapping and are housed in the same optical subsystem. The instrument is composed by the Optics Module (OM), the Proximity Electronic box (PEM), housed inside the Optics Module, and the Main Electronics box (ME). The PEM contains all the electronics needed to interface the Main Electronics, to drive the FPAs, the scan mirror and the cover mechanism and to perform the acquisition and conversion of the science and housekeeping data. The ME manages the operation of the two channels, gathers data and housekeeping information, stores the data, performs data compression, controls the cryocooler and interfaces the instrument with the S/C. A complete description of the instrument and its performance can be found in The VIR spectrometer, M.C. De Sanctis et al., Space Sci Rev DOI 10.1007/s11214-010-9668-5. Additional description of the VIR calibration is provided in the VIR Calibration document, located in the DOCUMENT/VIR CALIBRATION directory of the L1B archive volumes (see section 5.5). Documentation of known calibration limitations and instrument artifacts in the data are provided in the data set catalog files located in the CATALOG directory of all VIR archive volumes (see section 5.3).

2.1 Science Objectives

A Multispectral Imager - covering the range from the near UV (0.25 micron) to the near IR (5.0 micron) and having moderate to high spectral resolution and imaging capabilities - is an appropriate instrument for the determination of global (size, shape, albedo, etc.), and local (mineralogical features, topography, roughness, dust and gas production rates, etc.) properties of Vesta and Ceres. The primary scientific objectives of VIR during the Dawn mission are:

- study the mineralogy of Vesta and Ceres, and their environment,
- determine the nature of rock-forming minerals and their relative abundances,
- measure the temperature of their surfaces,
- generate physiographic maps of the surfaces.

Secondary objectives are:

- provide synthetic maps of the surface,
- merge data from different instruments through data fusion techniques,
- identify gaseous species emitted by the surface and physical condition of the exosphere, if any.

2.2 Detectors

The VIR optical system is a Shafer telescope matched through a slit to an Offner grating spectrometer. The Shafer consists of 5 mirrors mounted on an aluminum optical bench. The primary mirror is a scanning Beryllium mirror driven by a torque motor. The bench is machined from a single aluminum alloy billet and acts both as a cold plate and optical support structure, mounted on the ledge of the Cold Box. The Offner spectrometer consists of a mirror and a spherical convex diffraction grating housed in an aluminum structure that is flange mounted to the telescope.

The Optical Head contains the following items:

- telescope optical components, mountings and optical bench, and scan unit,
- spectrometer optical components, mountings and housing
- internal calibration system
- slit and shutter mechanism

- visible detector assembly
- infrared detector assembly
- external and internal baffles
- cover unit
- radiators

2.3 Electronics

2.3.1 Proximity Electronics

The Proximity Electronics consists of the following items:

- box structure
- mother board and connectors
- CCD boards
- IR board
- scan mirror and cover board

2.3.2 Main Electronics

The ME is physically separated from the Optics Module. It consists of the Digital Processing Units (DPUs), the S/C interface control units, the power supply for all the sub-units of the instrument excluding the cryocooler, the interface units and the coolers electronics. The DPU, S/C interfaces, instrument interfaces are also called DHSU (Data Handling and Support Unit). The VIR sub-systems (PEM, coolers, covers and scan mirror) are switched on/off by means of the Power Distribution Unit (PDU) of the ME/power supply unit, controlled by the DHSU. The main tasks of the DHSU are:

- acquire, pre-process, compress and format the science and calibration data
- control and power switch the sub-systems, the coolers and the covers
- health check the instrument and provide the operational status of VIR to the S/C
- execute uplink and downlink activities to and from VIR
- interpret and execute the telecommands
- manage and synchronize the activities between VIR and the S/C
- store the science data in the instrument Mass Memory (2 Gbit), before downloading to the S/C solid state recorder.

2.4 Operational Modes

In order to have more flexibility during the data acquisitions, 10 different operative modes have been implemented in the VIR flight software. Each mode is unique and is defined by a combination of parameters as spatial resolution, spectral resolution and slit dimension. The use of a specific mode is useful to reduce the data volume when full resolution is not required or to improve the SNR when the observation conditions are poor.

VIR has 10 operative modes depending on the spatial and spectral resolution. The maximum total resolution includes 432x256 pixels (high spectral and high spatial resolution), while the minimum total resolution includes 144x64 pixels (low spectral and low spatial resolution). For each acquisition, one of the possible operative modes is selected and it must be the same for both the IR and VIS channel.

Each focal plane is divided in 432 bands (spectral dimensions) and 256 samples (slit dimension). A Full Frame (FF) is composed by (432x256) pixels. A Sub-Frame (SF) is composed by (144x64) pixels while a Reduced Frame (RF) is composed by (432x64) pixels. In fig. 2 the frame, sub-frame and reduced-frame definitions are explained.

FF= Full Frame (432x256) pixels

SF=Sub-Frame (144x64) pixels

RF=Reduced Frame (432x64) pixels

SF

bands

RF

Figure 2. Frame, sub-frame and reduced-frame definitions

The modes can be classified in four sub-modes:

1. Full slit

In all four of the full slit modes all 12 sub-frames (four spatial, three spectral) are acquired (see fig.2), however, the onboard electronics can reduce the data volume (and resolution) by binning in the spatial, spectral, or both dimensions. In the "high spectral and high spatial" resolution mode, there is no binning and each pixel has its intrinsic resolution for a total of 432x256 pixels per image. The "high spectral and low spatial" resolution mode has 4 pixel bins in the spatial dimension thereby reducing the spatial resolution while preserving the spectral resolution an resulting in an image with 432x64 pixels. The "low spectral and high spatial" resolution mode has 3 pixel spectral bins yielding an image with 144x256 pixels. Finally, the "low spectral and low spatial" resolution mode has four spatial and three spectral bins producing an image with 144x64 pixels.

2. Quarter slit

When in this mode, a quarter of the slit (3 sub-frames, see fig. 2) is acquired and has only one binning for the low spectral and high spatial resolution to get an image of 144x64 pixels. The high spectral and high spatial resolution in this mode gives an image of 432x64 pixels. Which quarter of the slit is acquired is decided by the operator, usually the one centered at the boresight is used but this is not a constraint. The actual position along the slit of the acquired quarter can be found in the VIR_IR_START_X_POSITION, VIR_IR_START_Y_POSITION, VIR_VIS_START_X_POSITION and VIR_VIS_START_Y_POSITION keyword.

3. Summing

When in this mode, every stored frame is the result of a sum, pixel by pixel, of 4 consecutive acquisitions. Two resolutions are possible: High spectral low spatial (432x64) and Low spectral low spatial (144x64). Assuming the same choice of resolution, there is no difference in the qube size if in full slit, summing or average. The difference is in the acquisition duration; every frame in summing or average mode takes 4 times longer the equivalent frame in full slit mode.

4. Averaging

When in this mode, every stored frame is the result of an average pixel by pixel of 4 consecutive acquisitions. High spectral low spatial (432x64) and Low spectral low spatial (144x64). This mode and the summing one are used to improve the SNR when the observation conditions are particularly poor.

In the table 5 a summing of the image size for the different modes is showed.

Table 5. VIR Operational modes

Mode	Number of pixels stored	Number of Sub-Frames
Full slit		
High spectral high spatial	432x256	12
High spectral low spatial	432x64	3
Low spectral high spatial	144x256	4
Low spectral low spatial	144x64	1
Quarter slit		
High spectral high spatial 432x64		3
Low spectral high spatial	144x64	1
Summing		
High spectral low spatial	432x64	3
Low spectral low spatial	144x64	1
Averaging		
High spectral low spatial	432x64	3
Low spectral low spatial	144x64	1

2.5 Ground calibration

Before the integration of the VIR experiment on the DAWN spacecraft a full calibration of the instrument has been performed to completely characterize the instrumental performances. The calibrations steps necessary to correctly retrieve the scientific information from VIR data are:

- 1) Geometric calibration: measurement of IFOV, FOV and in-field distortions;
- 2) Spectral calibration: correlation between spectral dispersion axis of the focal planes with wavelength;
- 3) Spatial calibration: evaluation of the flat-field matrices necessary to homogenize the focal planes responses;
- 4) Radiometric calibration: determination of the Instrument Transfer Function (ITF), that

allows to convert digital numbers (DN) in physical units of spectral radiance (W m⁻² micron⁻¹ sterad⁻¹).

These quantities, continuously checked during the flight at each switch-on of the experiment, are used in the data pipeline before the scientific analysis. All the known instrumental effects are corrected during the calibration pipeline (ie spectral tilt). Up to now, we do not have evidence of spectral smile, however, for this one as for any other effect, a correction procedure will be included if in the future such effects will be quantified.

3. Data Set Overview

For each mission phase, 4 data sets will be delivered: raw visible, raw infrared, calibrated visible and calibrated infrared, all arranged as "qubes".

3.1 Data Sets

Table 6. PDS Data Sets

Proc	Data Set ID	DATA_SET_NAME	
Level			
EDR NASA-1A	DAWN-X-VIR-2-EDR-VIS-CRUISE-SPECTRA-V1.0	DAWN VIR RAW (EDR) CRUISE CHECKOUT/CALIB VISIBLE SPECTRA V1.0	
	DAWN-A-VIR-2-EDR-VIS-VESTA-SPECTRA-V1.0	DAWN VIR RAW (EDR) VESTA VISIBLE SPECTRA V1.0	
	DAWN-A-VIR-2-EDR-VIS-CERES-SPECTRA-V1.0	DAWN VIR RAW (EDR) CERES VISIBLE SPECTRA V1.0	
	DAWN-X-VIR-2-EDR-IR-CRUISE-SPECTRA-V1.0	DAWN VIR CRUISE RAW (EDR) CHECKOUT/CALIB INFRARED SPECTRA V1.0	
	DAWN-A-VIR-2-EDR-IR-VESTA-SPECTRA-V1.0	DAWN VIR RAW (EDR) VESTA INFRARED SPECTRA V1.0	
	DAWN-A-VIR-2-EDR-IR-CERES-SPECTRA-V1.0	DAWN VIR RAW (EDR) CERES INFRARED SPECTRA V1.0	
RDR NASA-1B	DAWN-X-VIR-3-RDR-VIS-CRUISE-SPECTRA-V1.0	DAWN VIR CAL (RDR) CRUISE CHECKOUT/CALIB VISIBLE SPECTRA V1.0	
	DAWN-A-VIR-3-RDR-VIS-VESTA-SPECTRA-V1.0	DAWN VIR CAL (RDR) VESTA VISIBLE SPECTRA V1.0	
	DAWN-A-VIR-3-RDR-VIS-CERES-SPECTRA-V1.0	DAWN VIR CAL (RDR) CERES VISIBLE SPECTRA V1.0	
	DAWN-X-VIR-3-RDR-IR-CRUISE-SPECTRA-V1.0	DAWN VIR CAL (RDR) CRUISE CHECKOUT/CALIB INFRARED SPECTRA V1.0	
	DAWN-A-VIR-3-RDR-IR-VESTA-SPECTRA-V1.0	DAWN VIR CAL (RDR) VESTA INFRARED SPECTRA V1.0	
	DAWN-A-VIR-3-RDR-IR-CERES-SPECTRA-V1.0	DAWN VIR CAL (RDR) CERES INFRARED SPECTRA V1.0	

3.2 Level-0 Data Flow

The DSC captures all of the payload instrument telemetry frames as binary files after the data have been cleaned up in the post-pass processing (reconstructed level-0 data). Post-pass processing is completed with 8 hours of each pass and typically is able to fix minor forms of data corruption (partial packet reconstruction, dropped time tags, etc.). These files are inventoried within the Dawn Science Database (DSDb) and made available to the teams for download at any time. The DSC prepares the documentation and metadata required in order to submit these products to the PDS to be saved (rather than archived). The PDS documentation threshold for saved data sets is substantially lower than for archived products. The raw decoded frames are not considered to be useful for the general science community but the bits will be preserved in their rawest form. The DSC will submit the telemetry frames to the PDS Small Bodies Node (SBN) (TBC) within a week of the end of each science phase. All level-0 data products are created with PDS "minimum" labels. Each level-0 data file contains the CCSDS (Consultative Committee for Space Data Systems) packets for a single APID (Application Process Identifier).

The Doppler Tracking data are used by the NAV and Gravity Science teams. These data flow from the DSN into the OSCAR-X system where they are accessible to the gravity team at JPL. Since these data do not flow directly into the DSC, the DSC staff will manually retrieve them from OSCAR-X and load them into the DSDb. Gravity Science investigators that are not at JPL will use the DSDb to retrieve the level-0 data for their analysis. This process is described in the operational interface agreement (OIA-DSC-409) between the Gravity Science Team and the DSC. Unlike the decoded frames, the level-0 Doppler Tracking data are archived with the PDS. DSC prepares these data for archive and submits them to the PDS SBN at the same time as the level-1a data products from the payload instruments.

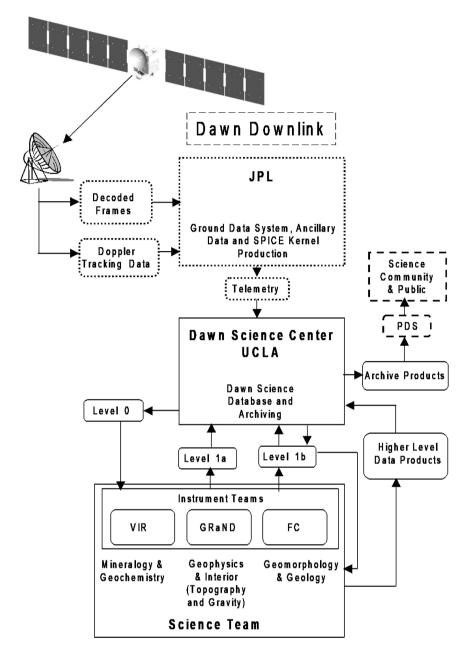


Figure 3. Dawn Science Data Flow. SPAA elements and products are outlined with solid black lines, MOS components with dotted lines, and PDS components with dashed lines.

3.3 Data Processing

3.3.1 EDR (Level 1a) Data Processing and Production

Level-0 data are retrieved by the VIR team and stored in the local archive, located at IFSI in Rome. The data are then fed into the EGSE and transformed in Level 1a data with a detached label.

3.3.2 RDR (Level 1b) Data Processing and Production

The functional steps that are being performed to create level 1b data, starting from level 1a data created by the ESGE, are listed below. A flowchart of this process is provided in Figure 4. The

performed steps are the same for the two focal planes, but different algorithms are being used. More details can be found in the *DAWN VIR Calibration Document*.

- The first step is the identification of the defective pixels. This activity has been done during the calibration of the focal planes, before the integration of the instrument.
- The second step is the check of the saturated pixels. This activity is actually related to the validation of the data. However, it is performed during the calibration process even if an ASCII file is created in order to get inputs for the validation process.
- The third step is the dark frames subtraction, which is made using the dark frames acquired together with the science data. A detailed explanation of the dark current subtraction procedure can be found in Section 8 of the DAWN VIR Calibration Document.
- The fourth step is the spectral calibration: a central wavelength and a spectral width are associated with every spectral channel of VIR. The coefficients were previously computed and are listed in an ASCII file used as input by the calibration procedure.
- The fifth step is the flat field correction. The coefficients used in this step were previously computed and are listed in an ASCII file used as input by the calibration procedure.
- The sixth and last step is the radiometric calibration: a radiance value is associated with every pixel in the core. The coefficients used in this step were previously computed and are listed in an ASCII file used as input by the calibration procedure.

The output of the calibration pipeline is a calibrated 3D matrix for each focal plane, to be used as input for the procedure creating the PDS level 1b archives.

Note that for Vesta calibrated (ITF V1) values in the spectral range [$2.534\mu m$ - $3.272\mu m$] were initially set to null due to problems in producing a good calibration at those wavelengths when compared to known sources. Prior to arrival at Ceres, the VIR team was able to produce an improved calibration (ITF V2) which removed the artifacts in the 3-micron region. The new calibration covers the full spectral range and is appropriate for use at both Vesta and Ceres. However, contamination in the 3-micron region that occurred during the Vesta HAMO 1 (VSH) phase related to cold-trapped volatiles which mimics a water vapor absorption has not been dealt with yet effectively, thus that portion of the spectrum has still been omitted from the VSH data. In other mission phases this problem has been avoided by frequent powering off of the cryocooler, allowing the trapped substance to evaporate. More information about this contamination is provided in the DATA_CONFIDENCE_NOTE section of the IR data set catalog files.

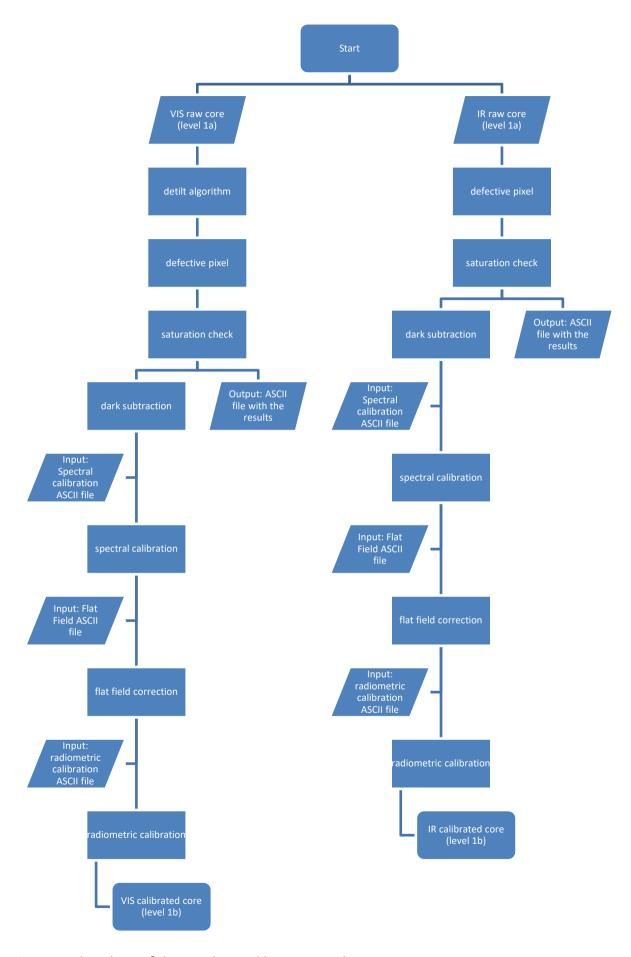


Figure 4. Flowchart of the VIR data calibration pipeline

3.4 Data Flow

The Instrument Teams retrieve the reconstructed Level-0 data from the DSDb and use it to produce the Level-1a (raw, reformatted) data sets. The raw telemetry data are decompressed, decoded, and formatted into scientifically useful data structures. These products, along with their required PDS documentation, form the level-1a data sets (EDRs). The Instrument Teams extract the reconstructed spacecraft ephemeris and pointing data (SPICE kernels) from the DSDb and use these data to compute the various geometry data that are included in the PDS labels associated with each data product. The Instrument Teams are required to submit the PDS-labeled EDRs to the DSDb within 7 days after the reconstructed data are made available to the teams (see OIA-DSC-406). These data are then available to the rest of the Science Team for validation and preliminary analysis. If any problems are discovered during validation or analysis, new products are produced by the VIR team and delivered to the DSC for use by the Science Team and eventual archive (see schedule) by the PDS. The VIR team also generates PDS catalog files and other documentation (activity reports, instrument performance reports, calibrations, etc.) and provides these files to the DSC for the internal distribution and archive.

After the data are validated by the Dawn Science Team, the DSC packages the data, catalog files, and documentation into PDS-compliant archive data volumes, one volume for each data set according to PDS volume organization standards (JPL-D-7669). The DSC is responsible for the creation of the PDS required files associated with archive volumes (AAREADME.TXT, VOLDESC.CAT, etc.), including the index table. The DSC then delivers the volumes to the PDS SBN in accordance with the SBN standard data delivery practices at the time of each delivery. Presently, the PDS SBN accepts volumes delivered electronically, on CDROM, and on DVD-R. EDR data volumes are to be delivered to the PDS SBN for peer review within 90 days of the end of each science phase (Approach, Survey, HAMO, LAMO, etc.). The DSC is responsible for following the archive submissions through the PDS peer review process until the data are finally accepted into the PDS archive. The Instrument Teams will support the DSC during this PDS process by providing any additional documentation that is requested by the PDS peer review panel.

Additional data processing is performed by the VIR team to produce calibrated level 1b (RDR) data products (radiometrically corrected spectra). The VIR team produces the processed products using the archived EDR data sets. The RDR data products, together with the calibration files that have been used in the calibration process, are submitted to the DSDb within a few months of the receipt of the corrected telemetry by ground data system. If during the course of the mission an improved calibration becomes available, the VIR team may choose to update the data in the DSDb using the latest version of the calibration. The VIR team is not obligated to provide updated RDR data products and any such resubmission would be negotiated with the Science Team. The DSDb system supports the resubmission of data sets.

The DSC has the same roles and responsibilities with respect to the generation of PDS archive compliant volumes for the RDR data sets as it does for the EDR data sets. Final RDR data volumes are publicly released by the PDS SBN within 6 months after asteroid departure. In order to support this schedule, peer review copies of the archive volumes will normally be delivered to the SBN 2 months prior to the final data release. The DSC and VIR Teams will support the PDS peer review process of the RDR data sets in the same manner as the EDR data sets. Peer review liens will be addressed in time to support the public release date. Final (corrected) archive volumes will be delivered to the SBN two weeks prior to the public release.

3.5 Data Release Schedule*

Table 7. Data Release Schedule

Level 0	DSC	Apr 2009	Aug 2011 to Jul 2012	Mar 2015 to Aug 2015
EDR - Level 1a	VIR/DSC	Oct 2009	Dec 2011 to Dec 2012	May 2015 to Sep 2015
RDR - Level 1b	VIR/DSC	Oct 2009	Apr 2013	Jan 2016
Derived Data	VIR	Apr 2010	Nov 2013	Jan 2016

^{*} Assumes current project schedule (arrival and departure dates)

4. Archive Volumes

This chapter describes the format of VIR standard product archive volumes. Data that comprise the VIR standard product archives will be formatted in accordance with Planetary Data System specifications [Planetary Science Data Dictionary, 2008; Planetary Data System Archive Preparation Guide, 2006; PDS Standards Reference, 2007].

4.1 Volume Format

Disk formats for the archive volumes will conform to the PDS standard for the applicable media. At present, the plan is to archive VIR data in online data volumes that are delivered to the SBN electronically. Although the volumes will be electronic, they will comply with the same volume organization standards that PDS formerly used to describe physical volumes on DVD or CDROM media.

4.2 Volume Labeling and Identification

Each VIR data set will be archived on a separate PDS volume. The volume naming convention is: DWNtpVIR dl

where:

d - detector (V - VIS; I - IR),

I - processing level (1A - EDR; 1B - RDR;),

t – mission target (X – cruise; M – Mars; V – Vesta; C - Ceres).

P – mission phase (only used for Ceres volumes: A – Approach; S – Survey; H – HAMO; L – LAMO)

For example, the Vesta VIS EDR volume will be named DWNVVIR_V1A and the Ceres Approach/RC3 IR RDR volume will be DWNCAVIR 11B.

4.3 Data Validation

4.3.1 Instrument Team Validation

The VIR team will be making the following checks on the data, before submitting them to the DSC:

- <u>Completeness of the data set:</u> it is checked that all the expected data were received by the EGSE and that there is no loss of packets. If the data set is complete, the value of the keyword DATA_QUALITY_ID is set to 1. If the data set is not complete, the EDR data are not padded with 0, and there is no way to reconstruct the missing information.
- <u>Acquisition conditions:</u> analysis of the telemetry to see if the instrument operated nominally.
- Quality of the data: check of the saturation, SNR (signal-to-noise ratio) and, if applicable, the quality of the outputs of the calibration pipeline.

4.3.2 Science Team Validation

The Dawn Science Team has access to the VIR EDR and RDR data sets for several months prior to their public release by the PDS. These are the data that the Science team uses for its initial data analysis and interpretation. Any data processing errors that are discovered through the use of the data are reported back to the VIR team so that they can be corrected. In addition, the Science Team uses the same documentation that is later released to the PDS during its analysis. If any of

the documentation is unclear, or if there are omissions in the documentation that hinder data analysis, these problems are reported back to the VIR team so that they can be corrected.

4.3.3 PDS Peer Review

The peer review panel consists of members of the instrument team, the DSC, and members of the PDS Small Bodies and Engineering Nodes, and at least two outside scientists actively working in the field of asteroid remote sensing science. The DSC is responsible for generating and delivering PDS-compliant volumes to the SBN. The PDS personnel are responsible for verifying that the volume(s) are fully compliant with PDS standards. The instrument team and outside science reviewers are responsible for verifying the content of the data set, the completeness of the documentation, and the usability of the data in its archive format. The peer review process is a two part process. First, the panel reviews this document and verifies that a volume produced to this specification will be useful. Next, the panel reviews a specimen volume to verify that the volume meets this specification and is indeed acceptable.

During the peer review process, the panel will normally identify errors or omissions in the archive documentation, problems with conformance with the PDS standards. All accepted peer review liens will be resolved prior to the public release of the data. Liens that require data product updates, or updates to the instrument or data set documentation will be addressed by the VIR team. Any problems identified with the volume format, volume documentation, index files, or other products produced by the Dawn Science Center will be corrected by the DSC. After the liens are resolved, the DSC will create and submit an updated archive volume to the PDS Small Bodies Node.

5. Archive Volume Contents

This section describes the contents of the VIR standard product archive collection volumes, including the file names, file contents, file types, and organizations responsible for providing the files. All the ancillary files described herein appear on each VIR archive volume, except where noted.

5.1 Root Directory Contents

The following files are contained in the root directory, and are produced by the DSC at UCLA. With the exception of the hypertext file and its label, all of these files are required by the PDS Archive Volume organization standards.

Table 8. Root Directory Contents

Root Directory Contents				
File Name	File Contents	File Provided By		
AAREADME.TXT	This file completely describes the Volume organization and contents (PDS label attached).	DSC		
ERRATA.TXT	A cumulative listing of comments and updates concerning all INST_ID Standard Data Products on all INST_ID Volumes in the Volume set published to date.	DSC		
VOLDESC.CAT	A description of the contents of this Volume in a PDS format readable by both humans and computers.	DSC		
MD5_CHECKSUM.TXT	File containing a listing of the MD5 checksum, and file location of every file on the volume.	DSC		

5.2 INDEX Directory Contents

The following files are contained in the INDEX directory and are produced by the DSC. The INDEX.TAB file contains a listing of all data products on the archive volume and is described by a detached PDS label (INDEX.LBL). The GEOM_INDEX.TAB file contains a listing of geometrical parameters associated with each data file. The values provided in this table have been extracted from the individual data product labels. GEOM_INDEX.TAB is described by a detached PDS label (GEOM_INDEX.LBL). The index table, label, and index information (INDXINFO.TXT) files are required by the PDS volume standards. The index tables include both required and optional columns.

Table 9. Index Table Contents

INDEX Table Contents					
Column Name	Format	Units	Description		
DATA_SET_ID	A38		Identifier of the data set to which the product belongs		
FILE_SPEC_NAME	A80		Complete path and file name relative to the volume root directory		
PRODUCT_ID	A30		PDS Product Identifier (typically file name, minus extension and version)		
VOLUME_ID	A11		Identifier of the volume on which the product is archived		
PRODUCT_CREATION_TIME	A23		File creation date/time		
START_TIME	A23		File start time – UTC at spacecraft		
STOP_TIME	A23		File end time – UTC at spacecraft		
IMAGE MID TIME	A23		The center time of the image or cube		

5.3 CATALOG Directory Contents

The completed PDS catalog files in the CATALOG directory provide a top-level understanding of the Dawn/VIR mission and its data products. The information necessary to create the files is provided by the VIR team and formatted into standard template formats by the DSC. The files in this directory are coordinated with the data engineers at both the DSC and the PDS SBN.

Table 10. Catalog Directory Contents

CATALOG Directory Contents					
File Name	File Provided By				
CATINFO.TXT	A description of the contents of this directory	DSC			
VIR_DDD_PPP_TTT_DS.CAT	PDS Data Set catalog description of the data set included on this volume DDD = detector (IR or VIS) PPP = processing (EDR or RDR) TTT = mission phase target (CRUISE, VESTA, or CERES)	VIR Team			
dawninsthost.cat	PDS instrument host (spacecraft) catalog description of the Dawn spacecraft	DSC			
VIR_INST.CAT PDS instrument catalog description of the VIR instrument		VIR Team			
dawnmission.cat	PDS mission catalog description of the Dawn mission	DSC			
VIR_PERSON.CAT	PDS personnel catalog description of VIR Team members and other persons involved with generation of VIR Data Products	VIR Team			
VIR_REF.CAT	VIR-related references mentioned in other *.CAT files	VIR Team			
X_TARG.CAT	PDS catalog description of target X (when included in the volume)	DSC			

5.4 CALIB Directory Contents

The calibration directory contains calibration files and procedures. Text files are described by attached PDS labels. Formatted documents are described by detached PDS labels. The calibration files contained in this directory are usually made available together with the calibrated (RDR level) data files.

Table 11. CALIB Directory Contents

CALIB Directory Contents				
File Name	File Contents	File Provided By		
CALINFO.TXT	A description of the contents of this directory	DSC		
DAWN_VIR_VIS_RESP_V2.DAT	432x256 floating precision matrix containing the Instrumental Transfer Function, including the VIS flatfield.	VIR Team		
DAWN_VIR_IR_RESP_V2.DAT	432x256 floating precision matrix containing the Instrumental Transfer Function, including the IR flatfield.	VIR Team		
DAWN_VIR_VIS_HIGHRES_SPE CAL_V2.TAB	The file contains the wavelengths, of the 432 bands of the visible focal plane (high spectral modes, see 2.4).	VIR Team		
DAWN_VIR_IR_HIGHRES_SPEC AL_V2.TAB	The file contains the wavelengths of the 432 bands of the infrared focal plane (high spectral modes, see 2.4).	VIR Team		
DAWN_VIR_VIS_NOMRES_SPE CAL_V2.TAB	The file contains the wavelengths of the 144 bands of the visible focal plane (low spectral modes, see 2.4).	VIR Team		

CALIB Directory Contents				
File Name	File Contents	File Provided By		
DAWN_VIR_IR_NOMRES_SPEC AL_V2.TAB	The file contains the wavelengths of the 144 bands of the infrared focal plane (low spectral modes, see 2.4).	VIR Team		
DAWN_VIR_IR_SOLAR_SPECTR UM_V2.TAB	The file contains solar spectrum irradiance for the infrared channel.	VIR Team		
DAWN_VIR_VIS_SOLAR_SPECT RUM_V2.TAB	The file contains solar spectrum irradiance for the visible channel.	VIR Team		
DAWN_VIR_VIS_WIDTH432_V2. TAB	The file contains the widths of the 432 bands of the visible focal plane (high spectral modes, see 2.4).	VIR Team		
DAWN_VIR_IR_WIDTH432_V2.T AB	The file contains the widths of the 432 bands of the infrared focal plane (high spectral modes, see 2.4).	VIR Team		
DAWN_VIR_VIS_WIDTH144_V2. TAB	The file contains the widths of the 144 bands of the visible focal plane (low spectral modes, see 2.4).	VIR Team		
DAWN_VIR_IR_WIDTH144_V2.T AB	The file contains the widths of the 144 bands of the infrared focal plane (low spectral modes, see 2.4).	VIR Team		
VIR_IR_CORRECTION_FACTOR .TAB	This file contains a series of correction factors 'alpha' that may be applied to each band of the VIR L-1B IR cubes to correct for a positive slope in the VIS-NIR range when compared to ground based spectra of the same target (Vesta and Ceres).	VIR Team		
VIR_VIS_CORRECTION_FACTO R.TAB	This file contains a series of correction factors 'alpha' that may be applied to each band of the VIR L-1B VIS cubes to correct for a positive slope in the VIS-NIR range when compared to ground based spectra of the same target (Vesta and Ceres).	VIR Team		

5.5 DOCUMENT Directory Contents

Archive documents are stored in the DOCUMENT directory branch of the archive volume. Each document is located in a separate subdirectory. Documents are stored either in simple ASCII text files with attached PDS labels (*.TXT) or in PDF-A (archive PDF) format with detached PDS labels.

Table 12. Document Directory Contents

	DOCUMENT Directory Contents			
File Name	File Contents	File Provided By		
DOCINFO.TXT	A description of the contents of this directory	DSC		
SCIENCE_PLAN	A directory containing copies of the Dawn Science Plan	Dawn Project		
CERES_COORD_SYS	A directory containing copies of the Ceres coordinate system description	Dawn Project		
SIS	A directory containing copies the data product and archive volume SIS (this document)	VIR Team		
VESTA_COORDINATES	A directory containing copies of the Vesta Coordinate Systems Document	Dawn Project		
VIR_CALIBRATION	A directory containing copies of the VIR Calibration Document	VIR Team		
VIR_LAMP_DESCRIPTION	A directory containing a copy of a document describing the VIR internal calibration lamp	DSC		
ENVI_TUTORIAL	A directory containing copies of the VIR ENVI Tutorial document			
ISIS_TUTORIAL	A directory containing copies of the VIR ISIS Tutorial document			

5.6 DATA Directory

The DATA directory contains the data products (labeled data files) produced by the VIR team.

5.6.1 File Naming Conventions

VIR spectral data are stored in QUBE format with detached PDS labels. Data cubes are named according to the suffix indicating the channel, the processing level, the spacecraft clock reset number and the acquisition SC_CLOCK_START_COUNT (integer part). The naming convention is the following:

```
VIR_sss_II_v_ sctime _z
```

where:

VIR indicates the instrument, fixed

sss indicates the sensor, IR or VIS for the infrared or visible spectrometers respectively

II indicates the processing level, either 1A or 1B

v indicates the clock reset number

sctime is the acquisition SC CLOCK START COUNT (integer part)

z indicates the data file version (1-9)

The extension is always QUB. For example, visible channel raw data acquisitions starting at SC CLOCK START COUNT = 21983325.39258 are named:

```
VIR VIS 1A 1 21983325 1.QUB
```

Due to internal synchronization delays, the same acquisition could be shifted by few seconds among the two channels.

The housekeeping data related to a given qube are stored in a table with a detached label. The extension of the file containing the table is TAB. The filename is similar to the corresponding data Qube, but for a 'HK' inserted before the file version number. As an example, the housekeeping information of the qube VIR_VIS_1A_1_21983325_1.QUB is stored in the file VIR_VIS_1A_1_21983325_HK_1.TAB. The HK tables for a give spectra are identical in both the 1A and 1B data.

The 1B data also includes "quality qubes". These files have a 'QQ' inserted before the file version number. Quality qubes contain information related to the calibration of the associated data qube.

5.6.2 Data Organization and Sub-directories

The DATA directory will normally be divided into subdirectories by observing period in order to keep the number of data files in each directory manageable. The cruise calibration volume will eventually contain many years of data. The first level of subdivision of this volume will be mission phase. The Vesta and Ceres data volumes will be subdivided by observation. Phase and observation level directories will be named following the convention:

```
yyyymmdd_xxx
where:
  yyyymmdd = start date (yyyy=year, mm=month, dd=day)
  xxx = phase or observation ID
```

Examples: 20110929_HAMO 20111006_CYCLE1 20110814_CYCLE2

if the mission timeline remains as it is today.

5.6.3 Required Files

Every file in the DATA path of a VIR archive volume is described by an external (detached) PDS label.

5.7 GEOMETRY Directory Contents

The GEOMETRY directory contains copies of the VIR SPICE metakernel (TM) files. TM files are SPICE text kernels that list the SPICE kernels that were used in data processing and in the calculation of the geometry parameters contained in the data label files. The SPICE kernels listed in these TM files are archived at the PDS-NAIF node.

VIR TM files are named according to the convention:

DAWN phase Rnn.TM

where:

phase indicates the mission phase covered by the TM file

nn indicates the TM file version number

For example the file DAWN_VSH_R03.TM is version 3 of the Vesta Science HAMO (VSH) metakernel.

5.8 BROWSE Directory

To the moment, there are no planned BROWSE products.

6. Data Format Descriptions

6.1.1 VIR data File Structure

EDR and RDR data products are organized in a similar way, that is three-dimensional matrices (a QUBE) containing the data + a TABLE containing associated housekeeping information. The labels are always detached.

A QUBE object is a multidimensional array (called the core) of sample values in multiple dimensions. The core is homogeneous, and can consist of unsigned byte, signed half-word or floating point full-word elements. QUBEs of one to three dimensions may have optional suffix areas in each axis.

The QUBE is the main data structure of the ISIS (Integrated Software for Imaging Spectrometers) system. A frequently used specialization of the QUBE object is the ISIS Standard Qube, which is a three-dimensional QUBE with two spatial dimensions and one spectral dimension. Its axes have the interpretations 'sample', 'line' and 'band'. Three physical storage orders are allowed: band-sequential, line-interleaved (band-interleaved-by-line) and sample-interleaved (band-interleaved-by-pixel).

The implementation selected for VIR data does not include suffix areas; the associated information is instead stored in a table.

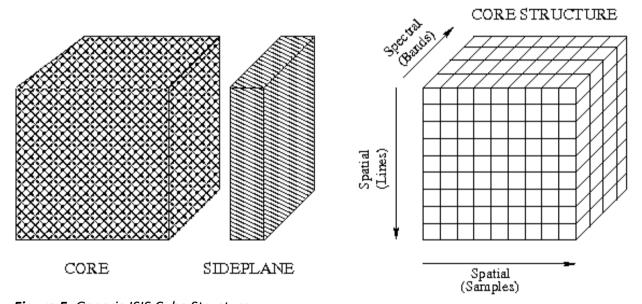


Figure 5. Generic ISIS Cube Structure

6.1.2 VIR EDR data File Structure

The VIR EDR data sets use the 3-D core structure to store the instrument data. A table is storing instrument housekeeping data. Spectra are stored intact for single sample (most rapidly varying component in the 3-D structure). All samples are collected at a single time, and are thus the next most rapidly varying component of the data core. Finally, QUBEs are constructed by assembling spatial lines that are either acquired in a push-broom mode (value field of the keyword SCAN_MODE_ID set to 0) or by using the VIR scan mirror that moves the slit across the target

body. The line direction is the most slowly varying component in the data core.

The data files include the data QUBE itself, a TABLE with the instrument housekeeping and the two detached labels. The labels are ASCII text and can be viewed using normal text viewers.

The following definitions apply to both EDR and RDR qubes (see fig. 6).

- Co-ordinate along x (slit axis) = SAMPLE
- Co-ordinate along y (scan axis) = LINE
- Co-ordinate along λ (spectral axis) = <u>BAND</u>

In the following table, the co-ordinate sizes for the different VIR operative modes are listed.

Table 13. VIR operative modes

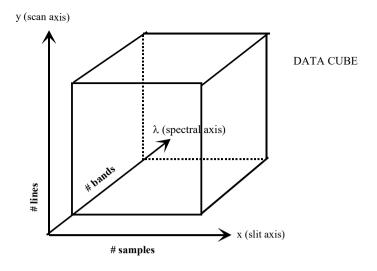
OPERATIVE MODE	#BANDS	#SAMPLES (1)	#LINES (2)
science full slit			
LOW SPATIAL	288	64	3600 ⁽³⁾
LOW SPECTRAL	binning 3 (144 VIS + 144 IR)	binning 4	
HIGH SPATIAL	288	256	900 (3)
LOW SPECTRAL	binning 3 (144 VIS + 144 IR)		
HIGH SPECTRAL	864	64	1200 ⁽³⁾
LOW SPATIAL	(432 VIS +432 IR)	binning 4	
HIGH SPECTRAL	864	256	300 ⁽³⁾
HIGH SPATIAL	(432 VIS +432 IR)		
science quarter slit ⁽⁴⁾			
HIGH SPECTRAL	864	64	1200 ⁽³⁾
HIGH SPATIAL	(432 VIS +432 IR)		
LOW SPECTRAL	288	64	3600 ⁽³⁾
HIGH SPATIAL	binning 3 (144 VIS + 144 IR)		
Calibration			
HIGH SPECTRAL	864	256	35
HIGH SPATIAL	(432 VIS +432 IR)		

⁽¹⁾ The max number of samples is also called <u>swath width</u> (Δx)

⁽²⁾ The max number of lines is also called swath length (Δy)

⁽³⁾ The number of lines to saturate the VIR on board mass memory of 1 Gbits (TBC)

⁽⁴⁾ The science quarter slit is an operational mode selectable by command: the position of the quarter slit is selectable by TC for the VIS channel, while it is fixed for the IR channel.



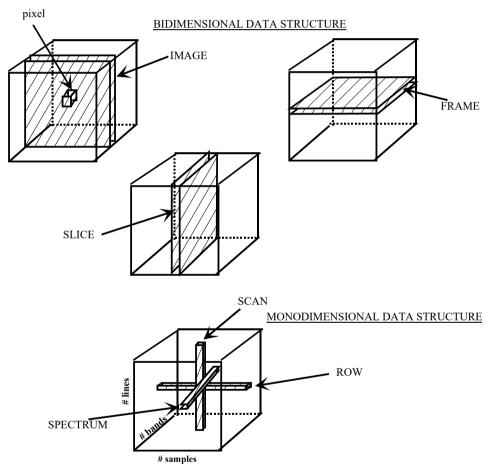


Figure 6. Definitions of data types

A <u>DATA CUBE</u> is a 3-dimensional matrix representing a set of data, i.e. the digital number vs. the two spatial co-ordinates (x,y) and the spectral one (λ) .

An <u>IMAGE</u> is a 2-dimensional matrix of the data cube, defined by selecting its # BAND.

A <u>FRAME</u> is a 2-dimensional matrix of the data cube, defined by selecting its # LINE (scan mirror in a fixed position).

A <u>SLICE</u> is a 2-dimensional matrix of the data cube, defined by selecting its # SAMPLE.

A <u>PIXEL</u> is an element of the image (associated to a # BAND), defined by selecting

SAMPLE and # LINE (i.e. spatial coordinates (x,y)).

For each pixel it is useful to define the following data structures:

- <u>SPECTRUM</u>, that is a 1-dimensional array along the λ axis of the data cube, passing through the selected pixel;
- ROW, that is a 1-dimensional array along the x axis of the data cube, passing through the selected pixel;
- <u>SCAN</u>, that is a 1-dimensional array along the y axis of the data cube, passing through the selected pixel.

6.1.2.1 Table structure

The frames composing a qube are downloaded as a series of packets, containing part of a given frame. Each packet begins with a secondary header, while a primary header is downloaded at the beginning of each stream of packets. All the housekeeping information related to the frames is coming with the primary and secondary header of the packets. The HK parameters are stored in a table as 33 fields with a variable number of bytes. Every line in the table corresponds to a frame in the qube data file. The number of table rows actually used is identical for each frame. This number is written in the value field of SUFFIX_ITEM keyword (see section 6.2). The following table details the content of the HK table.

Table 14. Information stored on each row of the housekeeping table

Start byte	Field name	Unit	Description
1	VERSION, TYPE, SECONDARY HEADER FLAG		Information derived from the secondary header of the packet containing the frame
4	APID		Information deriving from the secondary header of the packet containing the frame
8	PACKETS SEQUENCE CONTROL		Information deriving from the secondary header of the packet containing the frame
14	PACKETS LENGTH		Information deriving from the secondary header of the packet containing the frame
19	SCET TIME (CLOCK)		Spacecraft elapsed time referred to the frame
34	FRAME NUMBER		Number of frames in the current subsession/sequence step
38	FRAME COUNT		Frame in the current sub-session/ sequence step counter
42	SUBFRAME COUNT		Sub-frame in the current frame counter
45	PACKETS COUNT		Packet in the current sub-frame counter
48	SHUTTER STATUS		Status of the shutter during the data acquisition:

	1		1 - anany 0 - class (dark current
			1 = open; 0 = close (dark current acquisition)
57	CHANNEL IDENTIFIER		Identifier of the channel: 1 = VIS; 0 = IR
61	COMPRESSION MODE		Type of compression applied on the onboard data, before the transmission to Earth.
82	SPECTRAL RANGE		Spectral range that has been actually acquired.
107	CURRENT MODE		Operative mode (see tab. 5, pag. 14)
120	CURRENT SUBMODE		Operative submode (see tab. 5, pag. 14)
135	M IR EXPOSURE TIME	S	IRFPA exposure time
146	M IR TEMPERATURE	К	IRFPA temperature
157	M CCD EXPOSURE TIME	S	CCD exposure time
168	M CCD TEMPERATURE	K	CCD temperature
179	M MIRROR SINUS	DEG	Sinus of the electrical angle of the scan unit (commanded)
190	M MIRROR COSINE	DEG	Cosinus of the electrical angle of the scan unit (commanded)
201	M SPECTROMETER TEMPERATURE	К	Temperature of the spectrometer
212	M TELESCOPE TEMPERATURE	K	Temperature of the telescope
223	CCE COLD TIP	K	
234	RADIATOR TEMPERATURE	К	Temperature of the radiator
245	M SU MOTOR CURRENT	А	Scan unit motor temperature
256	LEDGE TEMPERATURE	К	Optical mounting ledge temperature
267	START NOISY BITS		This information is related to the compression algorithm applied onboard on the data.
270	END NOISY BITS		This information is related to the compression algorithm applied onboard on the data.
273	CR ROW		This information is related to the compression algorithm applied onboard on the data.
276	NUMBER OF NOISY BITS		This information is related to the compression algorithm applied onboard on the data.
279	SUB-FRAME DATA		This information is related to the compression algorithm applied onboard on the data.

285	SEQUENCE STEP	Step in the the TC sequence at the origin of
		the data

6.1.3 VIR RDR Data File Structure

The logical object that is storing the calibrated data is a QUBE with a detached label. Information relevant to the calibration process is stored in another qube formed by three planes (called 'quality qube'), with detached label. The filenames of the calibrated data are following the same formation rules as the raw data. A 'QQ' is inserted before the file version number in the filename of the quality qube.

The data in a RDR cube are expressed in radiance physical units (W m^{-2} μm^{-1} sterad⁻¹), saved in floating precision in BIP format (Bands, Sample, Line). The label is similar to the one of the corresponding EDR cube; a "NOTE" in the HISTORY OBJECT is keeping trace of the ITF file used in the calibration process.

The quality qube contains three planes:

- first plane: central wavelength of each pixel of the frame. This information is calculated through the on-ground spectral calibration measurements. The bands x sample matrix is expressed in floating precision in physical units (μm) and is generated by the calibration pipeline;
- **second plane**: FWHM of each pixel of the frame. The bands x sample matrix is expressed in floating precision in physical units (nm) and is generated by the calibration pipeline. During the on ground measurements the FWHM values were estimated only for the bands 93-96, 172-176, 412-415 for the VIS channel, and for bands 1-3, 212-215, 418-428 for the IR channel.
- **third plane**: flags identifying the quality of the signal of each pixel according to the following code (TBC):

VIS	
Regular pixel	0
Filter	1
Defective pixel	2
Detilt empty zone	3
Filter+Defective pixel	4
Filter+Detilt empty zone	5
Defective pixel + Detilt empty zone	6
Filter+Defective pixel+Detilt empty zone	7

IR	
Regular pixel	0
Filter	1
Defective pixel	
IRFPA failure zone	
Filter+Defective pixel	4

Filter+IRFPA failure zone	5
Defective pixel + IRFPA failure zone	6
Filter+Defective pixel+IRFPA failure zone	7

This information is stored in a byte array of bands x sample elements by the calibration pipeline. The array is single precision floating point by construction, including this plane.

6.2 VIR Labels description

The keywords contained in the VIR data products labels are listed in the following tables, together with a short description.

Table 15. Keywords contained in the VIR data products labels

Keyword	Value Units	Value Description
PDS VERSION ID	O mito	Value = "PDS3"
T BO_VERROIGN_IB		This is the version number of the PDS standard
		document that is valid when a data product label is
		created.
LABEL REVISION NOTE		Information on the actual version of the label
DATA SET NAME		See Table 6 for a list of valid values
DATA SET ID		See Table 6 for a list of valid values
PRODUCT ID		Actual name of the file containing the data; see
		section 5.6.1
PRODUCT TYPE		Possible values: EDR or RDR
PRODUCER FULL NAME		Value = "A. CORADINI"
PRODUCER INSTITUTION NAME		Value = "ISTITUTO NAZIONALE DI
		ASTROFISICA"
		Identifies the organization responsible for
		developing the data products.
PRODUCT_CREATION_TIME		Contains the date and time at which the PDS file
		was created in PDS time format.
PRODUCT_VERSION_ID		The version number of the PDS product.
RECORD_TYPE		Value = "FIXED_LENGTH"
		All VIR data files will be using a fixed-length record
		format.
RECORD_BYTES		Value = 512
		All VIR data files have a record length of 512 bytes.
FILE_RECORDS		The number of records number in the data file.
LABEL_RECORDS		The number of records of size RECORD_BYTES
		used by the label.
START_TIME		START_TIME gives the corrected UTC spacecraft
		time for the observation start.
		Format: yyyy-mm-ddThh:mm:ss.sss
STOP_TIME		STOP_TIME gives the corrected UTC spacecraft
		time for the observation stop; this keyword must
		always be present even if the stop time is unknown
INAAOE MID TIME		or unavailable.
IMAGE_MID_TIME		Corrected UTC spacecraft time for the middle
ODAOFODAFT OLOOK OTABT COUNT		observation time.
SPACECRAFT_CLOCK_START_COUNT		Start time represented in the native spacecraft
		clock counter format.
		Example: "1/250684401.857"

Keyword	Value Units	Value Description
SPACECRAFT_CLOCK_STOP_COUNT		Stop time represented in the native spacecraft clock counter format.
INSTRUMENT HOST NAME		Value = "DAWN"
INSTRUMENT HOST ID		Value = "DAWN"
MISSION_PHASE_NAME		See DAWN_MISSION.CAT for a list of valid
INSTRUMENT_NAME		values. Value = "VISIBLE AND INFRARED SPECTROMETER"
INSTRUMENT ID		Value = "VIR"
INSTRUMENT TYPE		Value = "IMAGING SPECTROMETER"
RIGHT_ASCENSION	degrees	EME-2000 right ascension of the center pixel in the image/spectra
DECLINATION	degrees	EME-2000 declination of the center pixel in the image/spectra
TWIST_ANGLE	degrees	The twist_angle element provides the angle of rotation about the optical axis relative to celestial coordinates. Together with the RIGHT_ASCENSION and DECLINATION values defines the pointing direction and orientation
CELESTIAL_NORTH_CLOCK_ANGLE	degrees	North celestial clock angle evaluated at the center pixel of the image/spectra
QUATERNION		Four values compose the quaternion; see kw QUATERNION_DESC
QUATERNION_DESC		The 4 parameters are calculated at the center time of the observation which is IMAGE_MID_TIME. The quaternion has the form: w, x, y, z (i.e. SPICE format)
SPACECRAFT_SOLAR_DISTANCE	km	The spacecraft_solar_distance element provides the distance from the spacecraft to the center of the sun
SC_SUN_POSITION_VECTOR	km	The sc_sun_position_vector element indicates the components of the position vector from observer to sun, center expressed in J2000 coordinates, and corrected for light time and stellar aberration, evaluated at epoch at which image was taken
SC_SUN_VELOCITY_VECTOR	km/s	The sc_sun_velocity_vector element indicates the components of the velocity vector of sun relative to observer, expressed in J2000 coordinates, and corrected for light time, evaluated at epoch at which image was taken
SPICE_FILE_NAME		Provides the name of the SPICE metakernel file, the file that identifies kernels used in data processing and geometry parameter calculations. e.g. "DAWN_VSH_R03.TM"
TARGET_NAME		Name of the observed target (e.g. "MARS", "4 VESTA", "ALPHA CARINAE", etc.)
TARGET_TYPE		Target type (e.g. "PLANET", "ASTEROID", "STAR")
COORDINATE_SYSTEM_NAME		Identifier indicating the coordinate system to which the state vectors are referenced.
COORDINATE_SYSTEM_CENTER_NAME		This kw identifies a named target, such as the Sun, a planet, a satellite or a spacecraft, as being the location of the center of the reference coordinate system. (e.g. "4 VESTA")
SUB_SPACECRAFT_ LATITUDE	degrees	Planetocentric latitude in COORDINATE_SYSTEM_NAME coordinates from SPICE
SUB_SPACECRAFT_ LONGITUDE	degrees	Planetocentric longitude in COORDINATE_SYSTEM_NAME coordinates from SPICE
SUB_SPACECRAFT_AZIMUTH	degrees	Value of the angle between the line from the center of an image to the subspacecraft point and a horizontal reference line (in the image plane) extending from the image center to the middle right

Keyword	Value	Value Description
Reyword	Units	value bescription
		edge of the image. From SPICE
SPACECRAFT_ALTITUDE	km	This keyword provides the distance from the
		spacecraft to the nearest point on a reference
		surface of the target body measured normal to that
TARGET_CENTER_DISTANCE	lem	surface Distance between the instrument and the center of
TARGET_CENTER_DISTANCE	km	mass of the target, from SPICE
SC_TARGET_POSITION_VECTOR		S/C position vector relative to the target in
		planetocentric coordinates
SC TARGET VELOCITY VECTOR		S/C velocity vector relative to the target in
		planetocentric coordinates
LOCAL_HOUR_ANGLE		Local hour angle at the center of the image/spectra
SUB_SOLAR_LATITUDE	degrees	Sub-solar latitude on the target in planetocentric
OUR COLAR LONGITURE		coordinates
SUB_SOLAR_LONGITUDE	degrees	Sub-solar longitude on the target in planetocentric coordinates
SUB_SOLAR_AZIMUTH	degrees	Sub-solar azimuth angle at the center of the
OOD_OOLAI_AZIMOTTI	degrees	image/spectra
INCIDENCE ANGLE	degrees	Incidence angle at the center of the image/spectra
EMISSION ANGLE	degrees	Emission angle at the center of the image/spectra
PHASE_ANGLE	degrees	Phase angle at the center of the image/spectra
SLANT_DISTANCE		Slant distance to the target evaluated at the center
		pixel of the image
MINIMUM_LATITUDE	degrees	The MINIMUM_LATITUDE specifies the
		southernmost latitude of the target, computed in
		the body-fixed, rotating coordinate system specified
		by the COORDINATE_SYSTEM_NAME keyword. For the determination of this values, the geometric
		values computed for the center of each element of
		the field of view (pixel) are considered. Each value
		is expressed in degrees in the [-90°, 90°] range,
		F9.5 format.
CENTER_LATITUDE	degrees	Center pixel planetocentric latitude for the
		image/spectra (N/A for calibration targets)
MAXIMUM_LATITUDE	degrees	The MAXIMUM_LATITUDE specifies the
		northernmost latitude of the target, computed in the
		body-fixed, rotating coordinate system specified by the COORDINATE SYSTEM NAME keyword. For
		the determination of this values, the geometric
		values computed for the center of each element of
		the field of view (pixel) are considered. Each value
		is expressed in degrees in the [-90°, 90°] range,
		F9.5 format.
WESTERNMOST_LONGITUDE	degrees	For Planetocentric coordinates and for
WESTERNMOST_LONGITUDE	degrees	For Planetocentric coordinates and for Planetographic coordinates in which longitude
WESTERNMOST_LONGITUDE	degrees	For Planetocentric coordinates and for Planetographic coordinates in which longitude increases toward the east, the westernmost
WESTERNMOST_LONGITUDE	degrees	For Planetocentric coordinates and for Planetographic coordinates in which longitude increases toward the east, the westernmost (leftmost) longitude of a spatial area (e.g.,a map,
WESTERNMOST_LONGITUDE	degrees	For Planetocentric coordinates and for Planetographic coordinates in which longitude increases toward the east, the westernmost (leftmost) longitude of a spatial area (e.g.,a map, mosaic, bin, feature or region) is the minimum
WESTERNMOST_LONGITUDE	degrees	For Planetocentric coordinates and for Planetographic coordinates in which longitude increases toward the east, the westernmost (leftmost) longitude of a spatial area (e.g.,a map,
	degrees	For Planetocentric coordinates and for Planetographic coordinates in which longitude increases toward the east, the westernmost (leftmost) longitude of a spatial area (e.g.,a map, mosaic, bin, feature or region) is the minimum numerical value of longitude unless it crosses the Prime Meridian. Each value is expressed in degrees, F9.5 format, in the [0°, 360°] range.
WESTERNMOST_LONGITUDE CENTER_LONGITUDE	degrees	For Planetocentric coordinates and for Planetographic coordinates in which longitude increases toward the east, the westernmost (leftmost) longitude of a spatial area (e.g.,a map, mosaic, bin, feature or region) is the minimum numerical value of longitude unless it crosses the Prime Meridian. Each value is expressed in degrees, F9.5 format, in the [0°, 360°] range. Center pixel planetocentric longitude for the
CENTER_LONGITUDE	degrees	For Planetocentric coordinates and for Planetographic coordinates in which longitude increases toward the east, the westernmost (leftmost) longitude of a spatial area (e.g.,a map, mosaic, bin, feature or region) is the minimum numerical value of longitude unless it crosses the Prime Meridian. Each value is expressed in degrees, F9.5 format, in the [0°, 360°] range. Center pixel planetocentric longitude for the image/spectra (N/A for calibration targets)
		For Planetocentric coordinates and for Planetographic coordinates in which longitude increases toward the east, the westernmost (leftmost) longitude of a spatial area (e.g.,a map, mosaic, bin, feature or region) is the minimum numerical value of longitude unless it crosses the Prime Meridian. Each value is expressed in degrees, F9.5 format, in the [0°, 360°] range. Center pixel planetocentric longitude for the image/spectra (N/A for calibration targets) For Planetocentric coordinates and for
CENTER_LONGITUDE	degrees	For Planetocentric coordinates and for Planetographic coordinates in which longitude increases toward the east, the westernmost (leftmost) longitude of a spatial area (e.g.,a map, mosaic, bin, feature or region) is the minimum numerical value of longitude unless it crosses the Prime Meridian. Each value is expressed in degrees, F9.5 format, in the [0°, 360°] range. Center pixel planetocentric longitude for the image/spectra (N/A for calibration targets) For Planetocentric coordinates and for Planetographic coordinates in which longitude
CENTER_LONGITUDE	degrees	For Planetocentric coordinates and for Planetographic coordinates in which longitude increases toward the east, the westernmost (leftmost) longitude of a spatial area (e.g.,a map, mosaic, bin, feature or region) is the minimum numerical value of longitude unless it crosses the Prime Meridian. Each value is expressed in degrees, F9.5 format, in the [0°, 360°] range. Center pixel planetocentric longitude for the image/spectra (N/A for calibration targets) For Planetocentric coordinates and for Planetographic coordinates in which longitude increases toward the east, the easternmost
CENTER_LONGITUDE	degrees	For Planetocentric coordinates and for Planetographic coordinates in which longitude increases toward the east, the westernmost (leftmost) longitude of a spatial area (e.g.,a map, mosaic, bin, feature or region) is the minimum numerical value of longitude unless it crosses the Prime Meridian. Each value is expressed in degrees, F9.5 format, in the [0°, 360°] range. Center pixel planetocentric longitude for the image/spectra (N/A for calibration targets) For Planetocentric coordinates and for Planetographic coordinates in which longitude increases toward the east, the easternmost (rightmost) longitude of a spatial area (e.g.,a map,
CENTER_LONGITUDE	degrees	For Planetocentric coordinates and for Planetographic coordinates in which longitude increases toward the east, the westernmost (leftmost) longitude of a spatial area (e.g.,a map, mosaic, bin, feature or region) is the minimum numerical value of longitude unless it crosses the Prime Meridian. Each value is expressed in degrees, F9.5 format, in the [0°, 360°] range. Center pixel planetocentric longitude for the image/spectra (N/A for calibration targets) For Planetocentric coordinates and for Planetographic coordinates in which longitude increases toward the east, the easternmost (rightmost) longitude of a spatial area (e.g.,a map, mosaic, bin, feature or region) is the maximum
CENTER_LONGITUDE	degrees	For Planetocentric coordinates and for Planetographic coordinates in which longitude increases toward the east, the westernmost (leftmost) longitude of a spatial area (e.g.,a map, mosaic, bin, feature or region) is the minimum numerical value of longitude unless it crosses the Prime Meridian. Each value is expressed in degrees, F9.5 format, in the [0°, 360°] range. Center pixel planetocentric longitude for the image/spectra (N/A for calibration targets) For Planetocentric coordinates and for Planetographic coordinates in which longitude increases toward the east, the easternmost (rightmost) longitude of a spatial area (e.g.,a map,
CENTER_LONGITUDE	degrees	For Planetocentric coordinates and for Planetographic coordinates in which longitude increases toward the east, the westernmost (leftmost) longitude of a spatial area (e.g.,a map, mosaic, bin, feature or region) is the minimum numerical value of longitude unless it crosses the Prime Meridian. Each value is expressed in degrees, F9.5 format, in the [0°, 360°] range. Center pixel planetocentric longitude for the image/spectra (N/A for calibration targets) For Planetocentric coordinates and for Planetographic coordinates in which longitude increases toward the east, the easternmost (rightmost) longitude of a spatial area (e.g.,a map, mosaic, bin, feature or region) is the maximum numercial value of longitude unless it crosses the Prime Meridian. Each value is expressed in degrees, F9.5 format, in the [0°, 360°] range.
CENTER_LONGITUDE	degrees	For Planetocentric coordinates and for Planetographic coordinates in which longitude increases toward the east, the westernmost (leftmost) longitude of a spatial area (e.g.,a map, mosaic, bin, feature or region) is the minimum numerical value of longitude unless it crosses the Prime Meridian. Each value is expressed in degrees, F9.5 format, in the [0°, 360°] range. Center pixel planetocentric longitude for the image/spectra (N/A for calibration targets) For Planetocentric coordinates and for Planetographic coordinates in which longitude increases toward the east, the easternmost (rightmost) longitude of a spatial area (e.g.,a map, mosaic, bin, feature or region) is the maximum numercial value of longitude unless it crosses the Prime Meridian. Each value is expressed in

Keyword	Value Units	Value Description
NORTH_AZIMUTH	degrees	North azimuth angle evaluated at the center pixel of the image/spectra
ORBIT NUMBER		Asteroid orbit number or "N/A"
PROCESSING LEVEL ID		CODMAC level (2 for EDR, 3 for RDR)
DATA_QUALITY_ID		Data quality indicator. Possible values are 0 if lines are missing, 1 if the data are complete; "NULL" is unevaluated.
DATA QUALITY DESC		Description of data quality kw.
TELEMETRY_SOURCE_ID		This keyword identifies the EGSE used to produce the data file.
CHANNEL_ID		Possible values: "VIS" and "IR". This keyword identifies the instrument channel producing the data and can have 2 possible
SOFTWARE_VERSION_ID		This keyword identifies the software used to write the labels and format the data.
INSTRUMENT_MODE_ID	The value of this keyword identifies the instrument mode. The valid values are the followings: SHSPEHSPAF SHSPELSPAF SHSPELSPAFSUM SLSPELSPAFSUM SLSPELSPAFSUM SLSPELSPAFSUM SHSPELSPAQ SHSPELSPAQ SHSPELSPAGA CHSPELSPAFMEA CHSPELSPAF CHSPELSPAF CHSPELSPAF CHSPELSPAF CHSPELSPAF CHSPELSPAF CHSPELSPAF CHSPELSPAF CLSPELSPAF CLSPELSPAF CLSPELSPAF CLSPELSPAF CHSPELSPAG CHSPELSPAG	
INSTRUMENT_MODE_DESC		This keyword describes the different values that INSTRUMENT_MODE_ID can assume S_H_SPE_H_SPA_F: Science, high spectral high spatial, Full slit S_H_SPE_L_SPA_F: Science, high spectral low spatial, Full slit S_H_SPE_L_SPA_F_SUM: Science, high spectral low spatial, Summing S_L_SPE_H_SPA_F: Science, Low spectral high spatial, Full slit S_L_SPE_L_SPA_F: Science, Low spectral low spatial, Full slit S_L_SPE_L_SPA_F_SUM: Science, Low spectral low spatial, Full slit S_L_SPE_L_SPA_G: Science, high spectral low spatial, Quarter slit S_L_SPE_H_SPA_Q: Science, low spectral high spatial, Quarter slit S_L_SPE_L_SPA_F_MEA: Science, high spectral low spatial, Meaning S_L_SPE_L_SPA_F_MEA: Science, low spectral low spatial, Meaning C_H_SPE_L_SPA_F: Calibration, high spectral high spatial, Full slit C_H_SPE_L_SPA_F: Calibration, high spectral low spatial, Full slit SPARE: CALIBRATION Spare C_L_SPE_H_SPA_F: Calibration, low spectral high

Keyword	Value Units	Value Description
		spatial, Full slit C_H_SPE_H_SPA_Q: Calibration, high spectral high spatial, Quarter slit C_L_SPE_H_SPA_Q: Calibration, low spectral
		high spatial, Quarter slit"
ENCODING_TYPE		Value (normally) = "0" (decompressed)
SCAN_MODE_ID		Scan mirror mode identifier. It is an integer in the range 0 to 10. 0 means that the mirror has not been used. The VIR scan mirror performs, when commanded, an angular movement around an axis parallel to the slit direction (y direction). There can be 10 different modes, each one identifying a given angular movement.
DAWN:SCAN_PARAMETER		See SCAN_PARAMETER_DESC. Example: "(-1.0, 0.1, 1, 33)"
SCAN_PARAMETER_DESC		"SCAN_START_ANGLE", "SCAN_STOP_ANGLE", "SCAN_STEP_ANGLE", "SCAN_STEP_NUMBER" This kw describes the movement of the scan mirror, defining start, stop and step angles. The fourth parameter is the number of acquisitions performed within one single scan unit position.
DAWN:SCAN_PARAMETER_UNIT		Value = ("DEGREES", "DEGREES", "DEGREES", "DIMENSIONLESS")
FRAME_PARAMETER		See FRAME_PARAMETER_DESC e.g. (100, 1, 5000, 5) This kw gives the details of the acquisition of the frames. EXPOSURE_DURATION is the integration time expressed in milliseconds; it is the exposure time of elementary exposures when summing is performed. FRAME_SUMMING is the number of elementary exposures summed during a time step (i.e, to build a frame). The product of EXPOSURE_DURATION and FRAME_SUMMING is the total integration time for each frame. EXTERNAL_REPETITION_TIME is the time required for a frame acquisition cycle (> EXPOSURE_DURATION x FRAME_SUMMING). DARK_ACQUISITION_RATE is the number of frames acquired between two background measurements.
FRAME_PARAMETER_DESC		("EXPOSURE_DURATION", "FRAME_SUMMING", "EXTERNAL_REPETITION_TIME", "DARK_ACQUISITION_RATE")
DAWN: FRAME_PARAMETER_UNIT		Value =("S", "DIMENSIONLESS", "S", "DIMENSIONLESS")
DAWN:VIR_IR_START_X_POSITION		This keyword gives the X coordinate of the first CCD pixel used on the IR FPA. This quantity determines the correspondence between wavelength and spectral channels.
DAWN:VIR_IR_START_Y_POSITION		This keyword gives the Y coordinate of the first CCD pixel used on the IR FPA. This quantity determines the correspondence between wavelength and spectral channels.
DAWN:VIR_VIS_START_X_POSITION		This keyword gives the X coordinate of the first CCD pixel used on the VIS FPA. This quantity determines the correspondence between wavelength and spectral channels.
DAWN:VIR_VIS_START_Y_POSITION		This keyword gives the Y coordinate of the first CCD pixel used on the VIS FPA. This quantity determines the correspondence between

Keyword	Value Units	Value Description
		wavelength and spectral channels.
MAXIMUM_INSTRUMENT_TEMPERATURE		See INSTRUMENT_TEMPERATURE_POINT
		keyword to specify the measurement locations
		e.g. (176.6, 143.6, 144.6, 74.7)
INSTRUMENT_TEMPERATURE_POINT		("FOCAL_PLANE",
		"TELESCOPE",
		"SPECTROMETER",
		"CRYOCOOLER")
DAWN: INSTRUMENT_TEMPERATURE_UNIT	K	Value = ("K", "K" , "K" , "K")
PHOTOMETRIC_CORRECTION_TYPE		Value (normally) = NONE
OBJECT = QUBE (EDR data)	•	
AXES		AXES is the number of data axes in the QUBE
		object (always 3). AXES = 3
AXIS NAME		Value = "(BAND, SAMPLE, LINE)"
_		AXIS NAME indicates the organization of the
		object, bands interleaved by pixels, or BIP. It
		means that a complete spectrum is written
		contiguously, and spectra acquired at the same
		time step are written in sequence.
CORE_ITEMS		CORE_ITEMS are the dimensions of the data
_		cube. The three values specified are the spectral
		and spatial dimensions of the detector after binning
		(derived from INSTRUMENT MODE ID), and the
		number of frames acquired in the session.
		e.g. = (432, 256, 33)
CORE ITEM BYTES		CORE ITEM BYTES and CORE ITEM TYPE
		give the type of data in the cube core:
		CORE ITEM BYTES = 2 (16 bit integers) for raw
		data, and 4 (32 bit reals) for calibrated data,
		whatever the architecture used to write the data
		files (i.e., EGSE will not change byte encoding
		relative to the output of the instrument).
CORE ITEM TYPE		CORE ITEM BYTES and CORE ITEM TYPE
		give the type of data in the cube core:
		CORE ITEM TYPE = "MSB INTEGER" (16 bit
		integers, MSB encoding) for raw data, and
		"IEEE_REAL" (32 bit reals) for calibrated data,
		whatever the architecture used to write the data
		files (i.e., EGSE will not change byte encoding
		relative to the output of the instrument).
CORE BASE		CORE BASE and CORE MULTIPLIER allow
_		scaling of data (useful for calibrated data only):
		true value = BASE + (MULTIPLIER *
		stored_value).
		Values below the keyword
		CORE VALID MINIMUM are reserved for special
		use, following an ISIS convention.
		CORE_BASE = 0 always in this data set
CORE MULTIPLIER		CORE_MULTIPLIER = 1.0 always in this data set.
CORE VALID MINIMUM		Values below the keyword
		CORE_VALID_MINIMUM are reserved for special
		use, following an ISIS convention.
		Value = 0
CORE NULL		CORE NULL is an optional code indicating invalid
- -		data.
		Value = -32768
CORE LOW REPR SATURATION		Value = -32767 – always in this data set
CORE_LOW_INSTR_SATURATION		Value = -32767 – always in this data set
CORE HIGH REPR SATURATION		Value = -32767 – always in this data set
CORE_HIGH_INSTR_SATURATION		Value = -32767 – always in this data set
CORE NAME		CORE NAME is the physical quantity recorded in
OORE_INAME		the cube (required for ISIS).
		l me cane fredamed in 1919).

Keyword	Value Units	Value Description
		Value = "RAW_DATA_NUMBER"
CORE_UNIT		CORE_UNIT is the unit of data stored in the cube. Value = "DIMENSIONLESS"
SUFFIX_BYTES		Number of suffix bytes; it is always 4 only for ISIS compliance, since there are no suffix
		planes
SUFFIX_ITEMS		Suffix planes: always (0,0,0) because there are no suffix planes
BAND_BIN_CENTER		Vector containing the center wavelength value to which each band is corresponding
BAND_BIN_WIDTH		Vector containing the width of the wavelength value to which each band is corresponding
BAND_BIN_UNIT		Units in which the wavelength are given
BAND_BIN_ORIGINAL_BAND		Vector giving the correspondence with the original bands

6.2.1 VIR Local keywords

A small number of local keywords has been defined in order to better describe VIR data. The VIR local keywords, with their meaning and values, are the following:

Table 16. VIR Local keywords

Keyword	Value	Value Description
	Units	
DAWN:SCAN_PARAMETER		This kw defines the movement of the scan mirror,
		defining start, stop and step angles. The fourth
		parameter is the number of acquisitions performed
		within one single scan unit position (as described by
		SCAN_PARAMETER_DESC). Example:
		"(-1.0, 0.1, 1, 33)"
DAWN:SCAN_PARAMETER_UNIT		This keyword defines the units used in
		SCAN_PARAMETER
		Value = ("DEGREES", "DEGREES", "DEGREES",
		"DIMENSIONLESS")
DAWN: FRAME_PARAMETER_UNIT		This keyword defines the units used in
		FRAME_PARAMETER
		Value = ("S", "DIMENSIONLESS", "S",
		"DIMENSIONLESS")
DAWN: INSTRUMENT_TEMPERATURE_UNIT	K	This keyword defines the units of
		MAXIMUM_INSTRUMENT_TEMPERATURE
		Value = ("K", " K", " K", " K)
DAWN:VIR_IR_START_X_POSITION		This keyword gives the X coordinate of the first CCD
		pixel used on the IR FPA (spectral pixel). This
		quantity determines the correspondence between
		wavelength and spectral channels.
DAWN:VIR_IR_START_Y_POSITION		This keyword gives the Y coordinate of the first CCD
		pixel used on the IR FPA (spatial pixel). This
		quantity determines the correspondence between
		wavelength and spectral channels.
DAWN:VIR_VIS_START_X_POSITION		This keyword gives the X coordinate of the first CCD
		pixel used on the VIS FPA (spectral pixel). This
		quantity determines the correspondence between
		wavelength and spectral channels.
DAWN:VIR_VIS_START_Y_POSITION		This keyword gives the Y coordinate of the first CCD
		pixel used on the VIS FPA (spatial pixel). This
		quantity determines the correspondence between
		wavelength and spectral channels.

Appendix A. Sample PDS Labels

Data Product Labels: EDR data

This is an example of a detached label for an IR EDR file, named VIR_IR_1A_1_369819195_2.QUB. The data have been acquired with the infrared channel, during the Vesta Transfer to HAMO phase of the mission.

```
PDS VERSION ID = PDS3
LABEL REVISION NOTE = "MTC 11-10-2011"
/* Dataset and Product Information */
DATA SET NAME = "DAWN VIR RAW (EDR) VESTA INFRARED SPECTRA V1.0"
DATA SET ID = "DAWN-A-VIR-2-EDR-IR-VESTA-SPECTRA-V1.0"
PRODUCT \overline{ID} = "VIR IR 1A 1 369819195"
PRODUCT TYPE = EDR
PRODUCER FULL NAME = "A. CORADINI"
PRODUCER INSTITUTION NAME = "ISTITUTO NAZIONALE DI ASTROFISICA"
PRODUCT CREATION TIME = 2014-01-02T14:26:40.300
PRODUCT VERSION ID = "02"
/* File Information */
RECORD TYPE = FIXED LENGTH
RECORD BYTES = 512
FILE \overline{\text{RECORDS}} = 26784
LABEL RECORDS = 46
/* Time Information */
START TIME = 2011-09-20T19:32:08.774
STOP \overline{\text{TIME}} = 2011-09-20T19:42:18.516
\overline{\text{IMAGE}} MID \overline{\text{TIME}} = 2011-09-20\overline{1}9:37:13.645
SPACECRAFT CLOCK START COUNT = "1/369819194.8588"
SPACECRAFT CLOCK STOP COUNT = "1/369819804.6010"
/* Mission description parameters */
INSTRUMENT HOST NAME = "DAWN"
INSTRUMENT HOST ID = "DAWN"
MISSION PHASE NAME = "VESTA TRANSFER TO HAMO (VTH)"
/* Instrument description parameters */
INSTRUMENT NAME = "VISIBLE AND INFRARED SPECTROMETER"
INSTRUMENT ID = "VIR"
INSTRUMENT TYPE = "IMAGING SPECTROMETER"
DESCRIPTION = "Geometrical data use the Claudia Double-Prime
coordinate system. For further information please refer to the coordinate
system document in the Document directory"
                                                                */
/* Celestial Geometry
RIGHT ASCENSION
                                   = 294.982 <degrees>
DECLINATION
                                   = -45.862 <degrees>
TWIST ANGLE
                                  = 212.773 <degrees>
CELESTIAL NORTH CLOCK ANGLE
                                  = 327.227 <degrees>
OUATERNION
                                   = ( 0.18145,
                                       -0.06296,
                                       -0.92459,
                                        0.32901)
QUATERNION DESC
     Above parameters are calculated at the center time of the observation
```

```
which is 2011-09-20T19:37:13.645. The quaternion has the form:
      w, x, y, z (i.e. SPICE format)."
/* Solar geometry
SPACECRAFT_SOLAR_DISTANCE = 341460541.0 <km>
SC_SUN_POSITION_VECTOR = (-282638804.9 <km>,
                                               162420911.9 <km>,
                                               101636875.2 <km>)
SC SUN VELOCITY_VECTOR
                                       = (-12.248 < km/s),
                                            -15.261 < km/s >
                                               -4.342 < km/s > )
/* SPICE Kernels
                                                                           */
SPICE FILE NAME
                                        = "DAWN VTH R02.TM"
                                        = "4 VESTA"
TARGET NAME
                                        = "ASTEROID"
TARGET TYPE
/* COORDINATE SYSTEM
COORDINATE_SYSTEM_NAME = "VESTA_FIXED"
COORDINATE_SYSTEM_CENTER_NAME = "4 VESTA"
/* COORDINATE SYSTEM
/* Geometry in "VESTA FIXED" coordinates from SPICE
SUB_SPACECRAFT_LATITUDE = -4.168 <degrees>
SUB_SPACECRAFT_LONGITUDE = 254.994 <degrees>
SUB_SPACECRAFT_AZIMUTH = 139.951 <degrees>
SPACECRAFT_ALTITUDE = 667.1 <km>
TARGET_CENTER_DISTANCE = 947.3 <km>
SPACECRAFT_ALTITUDE =
TARGET_CENTER_DISTANCE =
SC_TARGET_POSITION_VECTOR = (
                                                      317.0 < km >,
                                                      -650.3 < km >,
                                                      -612.8 < km > )
SC TARGET VELOCITY VECTOR = (0.053 < km/s),
                                               -0.073 < km/s >,
                                                0.101 < km/s > )
                                 = 147.408 <degrees>
= -27.351 <degrees>
= 287.585 <degrees>
= 108.829 (3)
LOCAL HOUR ANGLE
SUB_SOLAR_LATITUDE
SUB_SOLAR_LONGITUDE
SUB_SOLAR_AZIMUTH
                                       = 108.928 <degrees>
                                                                          */
/* Illumination
                                     = 31.075 <degrees>
INCIDENCE ANGLE
EMISSION ANGLE
                                       = 16.426 <degrees>
                                        = 40.769 <degrees>
PHASE ANGLE
/* Image parameters
                                                                          * /
= 136.862 <degrees>
NORTH AZIMUTH
ORBIT NUMBER
                                         = "N/A"
/* Data description parameters */
PROCESSING LEVEL ID = "2"
DATA QUALITY ID = "1"
```

```
DATA OUALITY DESC = "0:INCOMPLETE; 1:COMPLETE"
TELEMETRY SOURCE ID = "EGSE"
CHANNEL ID = "IR"
SOFTWARE VERSION ID = "EGSE V1.14, AMDLSpace"
/* Instrument status */
INSTRUMENT MODE ID = "S H SPE H SPA F"
INSTRUMENT MODE DESC =
 "S H SPE H SPA F: Science, high spectral high spatial, Full slit
  S H SPE L SPA F: Science, high spectral low spatial, Full slit
  S H SPE L SPA F SUM: Science, high spectral low spatial, Summing
  S L SPE H SPA F: Science, Low spectral high spatial, Full slit
  S L SPE L SPA F: Science, Low spectral low spatial, Full slit
  S L SPE L SPA F SUM: Science, Low spectral low spatial, Summing
  S H SPE H SPA Q: Science, high spectral high spatial, Quarter slit
  S L SPE H SPA Q: Science, low spectral high spatial, Quarter slit
  S H SPE L SPA F MEA: Science, high spectral low spatial, Meaning
  S_L_SPE_L_SPA_F_MEA: Science, low spectral low spatial, Meaning
   H SPE H SPA F: Calibration, high spectral high spatial, Full slit
  C H SPE L SPA F: Calibration, high spectral low spatial, Full slit
  SPARE: CALIBRATION Spare
  C L SPE H SPA F: Calibration, low spectral high spatial, Full slit
  C_L_SPE_L_SPA_F: Calibration, low spectral low spatial, Full slit
  C H SPE H SPA Q: Calibration, high spectral high spatial, Quarter slit
  C L SPE H SPA Q: Calibration, low spectral high spatial, Quarter slit"
ENCODING TYPE = "N/A"
SCAN\_MODE\_ID = "4"
DAWN:SCAN_PARAMETER = (-3.7, -3.7, 4500, 60)
SCAN PARAMETER DESC = ("SCAN START ANGLE", "SCAN STOP ANGLE",
"SCAN STEP ANGLE", "SCAN STEP NUMBER")
DAWN:SCAN PARAMETER UNIT = ("DEGREES", "DEGREES", "DEGREES", "DIMENSIONLESS")
FRAME PARAMETER = (0.7, 1, 10, 59)
FRAME PARAMETER DESC = ("EXPOSURE DURATION", "FRAME SUMMING",
"EXTERNAL REPETITION TIME", "DARK_ACQUISITION_RATE")
DAWN: FRAME PARAMETER UNIT = ("S", "DIMENSIONLESS", "S", "DIMENSIONLESS")
DAWN: VIR IR START X POSITION=1
DAWN: VIR IR START Y POSITION=7
MAXIMUM INSTRUMENT TEMPERATURE = (80.5, 138.6, 138.6, 74.6)
INSTRUMENT TEMPERATURE POINT = ("FOCAL PLANE", "TELESCOPE", "SPECTROMETER",
"CRYOCOOLER")
DAWN: INSTRUMENT TEMPERATURE UNIT = ("K", "K", "K", "K")
PHOTOMETRIC CORRECTION TYPE = "NONE"
/* Pointers to first record of objects in file */
^{\text{HISTORY}} = 48
OBJECT = HISTORY
END OBJECT = HISTORY
^QUBE = "VIR IR 1A 1 369819195 2.QUB"
/* Description of the object contained in the file */
OBJECT = OUBE
     Standard cube Keywords */
AXES = 3
 AXIS NAME = (BAND, SAMPLE, LINE)
 CORE ITEMS = (432, 256, 62)
 CORE ITEM_BYTES = 2
 CORE ITEM TYPE = MSB INTEGER
 CORE BASE = 0.0
 CORE MULTIPLIER = 1.0
 CORE VALID MINIMUM = 0
 CORE NULL = -32768
 CORE LOW REPR SATURATION = -32767
```

```
CORE LOW INSTR SATURATION = -32767
 CORE HIGH REPR SATURATION = -32767
 CORE HIGH INSTR SATURATION = -32767
 CORE NAME = "RAW DATA NUMBER"
 CORE UNIT = DIMENSIONLESS
      Suffix definition */
 SUFFIX BYTES = 4
                                          0,
 SUFFIX ITEMS =
                                                    0)
                                  0,
/* Spectral axis description */
      GROUP = BAND BIN
      BAND BIN CENTER =
(1.021, 1.030, 1.040, 1.049, 1.059, 1.068, 1.078, 1.087, 1.096, 1.106, 1.115, 1.125,
1.134,1.144,1.153,1.163,1.172,1.182,1.191,1.200,1.210,1.219,1.229,1.238,
1.248, 1.257, 1.267, 1.276, 1.286, 1.295, 1.305, 1.314, 1.323, 1.333, 1.342, 1.352,
1.361,1.371,1.380,1.390,1.399,1.409,1.418,1.428,1.437,1.446,1.456,1.465,
1.475, 1.484, 1.494, 1.503, 1.513, 1.522, 1.532, 1.541, 1.550, 1.560, 1.569, 1.579,
1.588, 1.598, 1.607, 1.617, 1.626, 1.636, 1.645, 1.655, 1.664, 1.673, 1.683, 1.692,
1.702, 1.711, 1.721, 1.730, 1.740, 1.749, 1.759, 1.768, 1.777, 1.787, 1.796, 1.806,
1.815, 1.825, 1.834, 1.844, 1.853, 1.863, 1.872, 1.882, 1.891, 1.900, 1.910, 1.919,
1.929, 1.938, 1.948, 1.957, 1.967, 1.976, 1.986, 1.995, 2.005, 2.014, 2.023, 2.033,
2.042,2.052,2.061,2.071,2.080,2.090,2.099,2.109,2.118,2.127,2.137,2.146,
2.156, 2.165, 2.175, 2.184, 2.194, 2.203, 2.213, 2.222, 2.232, 2.241, 2.250, 2.260,
2.269, 2.279, 2.288, 2.298, 2.307, 2.317, 2.326, 2.336, 2.345, 2.355, 2.364, 2.373,
2.383,2.392,2.402,2.411,2.421,2.430,2.440,2.449,2.459,2.468,2.477,2.487,
2.496, 2.506, 2.515, 2.525, 2.534, 2.544, 2.553, 2.563, 2.572, 2.582, 2.591, 2.600,
2.610, 2.619, 2.629, 2.638, 2.648, 2.657, 2.667, 2.676, 2.686, 2.695, 2.705, 2.714,
2.723,2.733,2.742,2.752,2.761,2.771,2.780,2.790,2.799,2.809,2.818,2.827,
2.837, 2.846, 2.856, 2.865, 2.875, 2.884, 2.894, 2.903, 2.913, 2.922, 2.932, 2.941,
2.950, 2.960, 2.969, 2.979, 2.988, 2.998, 3.007, 3.017, 3.026, 3.036, 3.045, 3.055,
3.064, 3.073, 3.083, 3.092, 3.102, 3.111, 3.121, 3.130, 3.140, 3.149, 3.159, 3.168,
3.177, 3.187, 3.196, 3.206, 3.215, 3.225, 3.234, 3.244, 3.253, 3.263, 3.272, 3.282,
3.291, 3.300, 3.310, 3.319, 3.329, 3.338, 3.348, 3.357, 3.367, 3.376, 3.386, 3.395,
3.405,3.414,3.423,3.433,3.442,3.452,3.461,3.471,3.480,3.490,3.499,3.509,
3.518,3.527,3.537,3.546,3.556,3.565,3.575,3.584,3.594,3.603,3.613,3.622,
3.632,3.641,3.650,3.660,3.669,3.679,3.688,3.698,3.707,3.717,3.726,3.736,
3.745,3.754,3.764,3.773,3.783,3.792,3.802,3.811,3.821,3.830,3.840,3.849,
3.859,3.868,3.877,3.887,3.896,3.906,3.915,3.925,3.934,3.944,3.953,3.963,
3.972,3.982,3.991,4.000,4.010,4.019,4.029,4.038,4.048,4.057,4.067,4.076,
4.086, 4.095, 4.104, 4.114, 4.123, 4.133, 4.142, 4.152, 4.161, 4.171, 4.180, 4.190,
4.199, 4.209, 4.218, 4.227, 4.237, 4.246, 4.256, 4.265, 4.275, 4.284, 4.294, 4.303,
4.313, 4.322, 4.332, 4.341, 4.350, 4.360, 4.369, 4.379, 4.388, 4.398, 4.407, 4.417,
4.426, 4.436, 4.445, 4.454, 4.464, 4.473, 4.483, 4.492, 4.502, 4.511, 4.521, 4.530,
4.540, 4.549, 4.559, 4.568, 4.577, 4.587, 4.596, 4.606, 4.615, 4.625, 4.634, 4.644,
4.653, 4.663, 4.672, 4.682, 4.691, 4.700, 4.710, 4.719, 4.729, 4.738, 4.748, 4.757,
4.767, 4.776, 4.786, 4.795, 4.804, 4.814, 4.823, 4.833, 4.842, 4.852, 4.861, 4.871,
4.880, 4.890, 4.899, 4.909, 4.918, 4.927, 4.937, 4.946, 4.956, 4.965, 4.975, 4.984,
4.994,5.003,5.013,5.022,5.032,5.041,5.050,5.060,5.069,5.079,5.088,5.098)
          BAND BIN WIDTH
(0.0140, 0.0140, 0.0140, 0.0140, 0.0140, 0.0140, 0.0140, 0.0140, 0.0140, 0.0140, 0.0139,
0.0139,0.0139,0.0139,0.0139,0.0139,0.0139,0.0139,0.0139,0.0139,0.0139,0.0139,
0.0139,0.0139,0.0139,0.0139,0.0139,0.0139,0.0139,0.0139,0.0138,0.0138,0.0138,
0.0138, 0.0138, 0.0138, 0.0138, 0.0138, 0.0138, 0.0138, 0.0137, 0.0137, 0.0137, 0.0137, 0.0137, 0.0137, 0.0137, 0.0137, 0.0137, 0.0137, 0.0137, 0.0137, 0.0137, 0.0137, 0.0137, 0.0137, 0.0137, 0.0137, 0.0137, 0.0137, 0.0137, 0.0137, 0.0137, 0.0137, 0.0137, 0.0137, 0.0137, 0.0137, 0.0137, 0.0137, 0.0137, 0.0137, 0.0137, 0.0137, 0.0137, 0.0137, 0.0137, 0.0137, 0.0137, 0.0137, 0.0137, 0.0137, 0.0137, 0.0137, 0.0137, 0.0137, 0.0137, 0.0137, 0.0137, 0.0137, 0.0137, 0.0137, 0.0137, 0.0137, 0.0137, 0.0137, 0.0137, 0.0137, 0.0137, 0.0137, 0.0137, 0.0137, 0.0137, 0.0137, 0.0137, 0.0137, 0.0137, 0.0137, 0.0137, 0.0137, 0.0137, 0.0137, 0.0137, 0.0137, 0.0137, 0.0137, 0.0137, 0.0137, 0.0137, 0.0137, 0.0137, 0.0137, 0.0137, 0.0137, 0.0137, 0.0137, 0.0137, 0.0137, 0.0137, 0.0137, 0.0137, 0.0137, 0.0137, 0.0137, 0.0137, 0.0137, 0.0137, 0.0137, 0.0137, 0.0137, 0.0137, 0.0137, 0.0137, 0.0137, 0.0137, 0.0137, 0.0137, 0.0137, 0.0137, 0.0137, 0.0137, 0.0137, 0.0137, 0.0137, 0.0137, 0.0137, 0.0137, 0.0137, 0.0137, 0.0137, 0.0137, 0.0137, 0.0137, 0.0137, 0.0137, 0.0137, 0.0137, 0.0137, 0.0137, 0.0137, 0.0137, 0.0137, 0.0137, 0.0137, 0.0137, 0.0137, 0.0137, 0.0137, 0.0137, 0.0137, 0.0137, 0.0137, 0.0137, 0.0137, 0.0137, 0.0137, 0.0137, 0.0137, 0.0137, 0.0137, 0.0137, 0.0137, 0.0137, 0.0137, 0.0137, 0.0137, 0.0137, 0.0137, 0.0137, 0.0137, 0.0137, 0.0137, 0.0137, 0.0137, 0.0137, 0.0137, 0.0137, 0.0137, 0.0137, 0.0137, 0.0137, 0.0137, 0.0137, 0.0137, 0.0137, 0.0137, 0.0137, 0.0137, 0.0137, 0.0137, 0.0137, 0.0137, 0.0137, 0.0137, 0.0137, 0.0137, 0.0137, 0.0137, 0.0137, 0.0137, 0.0137, 0.0137, 0.0137, 0.0137, 0.0137, 0.0137, 0.0137, 0.0137, 0.0137, 0.0137, 0.0137, 0.0137, 0.0137, 0.0137, 0.0137, 0.0137, 0.0137, 0.0137, 0.0137, 0.0137, 0.0137, 0.0137, 0.0137, 0.0137, 0.0137, 0.0137, 0.0137, 0.0137, 0.0137, 0.0137, 0.0137, 0.0137, 0.0137, 0.0137, 0.0137, 0.0137, 0.0137, 0.0137, 0.0137, 0.0137, 0.0137, 0.0137, 0.0137, 0.0137, 0.0137, 0.0137, 0.0137, 0.0137, 0.0137, 0.0137, 0.0137, 0.0137, 0.0137, 0.0137, 0.0137, 0.0137, 0.0137, 0.0137, 0.01
0.0137,0.0137,0.0137,0.0137,0.0137,0.0136,0.0136,0.0136,0.0136,0.0136,0.0136,
0.0136, 0.0135, 0.0135, 0.0135, 0.0135, 0.0135, 0.0135, 0.0135, 0.0134, 0.0134, 0.0134,
0.0134,0.0134,0.0134,0.0134,0.0133,0.0133,0.0133,0.0133,0.0133,0.0133,0.0132,
0.0132,0.0132,0.0132,0.0132,0.0132,0.0131,0.0131,0.0131,0.0131,0.0131,0.0131,
0.0130,0.0130,0.0130,0.0130,0.0130,0.0129,0.0129,0.0129,0.0129,0.0129,0.0129,
0.0128,0.0128,0.0128,0.0128,0.0128,0.0128,0.0127,0.0127,0.0127,0.0127,0.0127,
```

0.0126, 0.0126, 0.0126, 0.0126, 0.0126, 0.0126, 0.0125, 0.0125, 0.0125, 0.0125, 0.0125, 0.0125, 0.0124, 0.0124, 0.0124, 0.0124, 0.0124, 0.0124, 0.0124, 0.0123, 0.010.0123, 0.0123, 0.0122, 0.0122, 0.0122, 0.0122, 0.0122, 0.0122, 0.0122, 0.0121, 0.010.0121, 0.0121, 0.0121, 0.0121, 0.0121, 0.0120, 0.010.0119, 0.0119, 0.0119, 0.0119, 0.0119, 0.0119, 0.0119, 0.0118, 0.0188, 0.010.0118, 0.0118, 0.0118, 0.0118, 0.0118, 0.0117, 0.017, 0.017, 0.017, 0.017, 0.017, 0.017, 0.017, 0.017, 0.017, 0.017, 0.017, 0.017, 0.017, 00.0117,0.0117,0.0117,0.0116,0.0116,0.0116,0.0116,0.0116,0.0116,0.0116,0.0116,0.0116, 0.0116, 0.0116, 0.0116, 0.0116, 0.0116, 0.0115, 0.015, 0.015, 0.015, 0.015, 0.015, 0.015, 0.015, 0.015, 0.015, 0.015, 0.015, 0.015, 0.015, 00.0115, 0.015, 0.015, 0.015, 0.015, 0.015, 0.015, 0.015, 0.015, 0.015, 0.015, 0.015, 0.015, 0.015, 00.0115, 0.015, 0.015, 0.015, 0.015, 0.015, 0.015, 0.015, 0.015, 0.015, 0.015, 0.015, 0.015, 0.015, 00.0115, 0.015, 0.015, 0.015, 0.015, 0.015, 0.015, 0.015, 0.015, 0.015, 0.015, 0.015, 0.015, 0.015, 00.0115, 0.015, 0.015, 0.015, 0.015, 0.015, 0.015, 0.015, 0.015, 0.015, 0.015, 0.015, 0.015, 0.015, 00.0115, 0.0116, 0.010.0116, 0.0117, 0.0117, 0.0117, 0.0117, 0.0117, 0.0117, 0.0117, 0.0117, 0.0117, 0.0117, 0.0118, 0.0117, 0.017, 0.017, 0.017, 0.017, 0.017, 0.017, 0.017, 0.017, 0.017, 0.017, 0.017, 0.017, 0.017, 00.0118, 0.0118, 0.0118, 0.0118, 0.0118, 0.0118, 0.0119, 0.010.0119,0.0120,0.0120,0.0120,0.0120,0.0120,0.0121,0.0121,0.0121,0.0121,0.0121, 0.0122,0.0122,0.0122,0.0122,0.0122,0.0123,0.0123,0.0123,0.0123,0.0124,0.0124, 0.0124,0.0124,0.0125,0.0125,0.0125,0.0125,0.0126,0.0126,0.0126,0.0126,0.0127, 0.0127,0.0127,0.0128,0.0128,0.0128,0.0128,0.0129,0.0129,0.0129,0.0130,0.0130, 0.0130,0.0131,0.0131,0.0131,0.0132,0.0132,0.0132,0.0133,0.0133,0.0133,0.0134, 0.0134,0.0134,0.0135,0.0135,0.0135,0.0136,0.0136,0.0137,0.0137,0.0137,0.0138, 0.0138, 0.0139, 0.0139, 0.0139, 0.0140, 0.0140, 0.0141, 0.0141, 0.0141, 0.0142, 0.010.0143,0.0143,0.0144,0.0144,0.0144,0.0145,0.0145,0.0146,0.0146,0.0147,0.0147, 0.0148, 0.0148, 0.0148, 0.0149, 0.0149, 0.0150, 0.0150, 0.0151, 0.0151, 0.0152, 0.0152, 0.0153, 0.0153, 0.0154, 0.0154, 0.0155, 0.0155, 0.0156, 0.0156, 0.0157, 0.0157, 0.0158, 0.0157, 0.0158, 0.010.0158, 0.0159, 0.0159, 0.0160, 0.0160, 0.0161, 0.0162, 0.0162, 0.0163, 0.0163, 0.0164,0.0164, 0.0165, 0.0165, 0.0166, 0.0167, 0.0167, 0.0168, 0.0168, 0.0169, 0.0169, 0.0170, 0.0169, 0.010.0171, 0.0171, 0.0172, 0.0172, 0.0173, 0.0173, 0.0174, 0.0175, 0.0175, 0.0176, 0.010.0177, 0.0178, 0.0178, 0.0179, 0.0180, 0.0180, 0.0181, 0.0181, 0.0182, 0.0183, 0.010.0184,0.0185,0.0185,0.0186)

BAND BIN UNIT = MICROMETER

BAND BIN ORIGINAL BAND = 29,30,31,32,33,34,35,36,37,38,39,40,41,42,43,44,45,46,47,48,49,50,51,52,53, 54,55,56,57,58,59,60,61,62,63,64,65,66,67,68,69,70,71,72,73,74,75,76,77,78, 79,80,81,82,83,84,85,86,87,88,89,90,91,92,93,94,95,96,97,98,99,100,101,102, 103,104,105,106,107,108,109,110,111,112,113,114,115,116,117,118,119,120,121, 122, 123, 124, 125, 126, 127, 128, 129, 130, 131, 132, 133, 134, 135, 136, 137, 138, 139, 140, 141,142,143,144,145,146,147,148,149,150,151,152,153,154,155,156,157,158,159, 160, 161, 162, 163, 164, 165, 166, 167, 168, 169, 170, 171, 172, 173, 174, 175, 176, 177, 178, 179,180,181,182,183,184,185,186,187,188,189,190,191,192,193,194,195,196,197, 198, 199, 200, 201, 202, 203, 204, 205, 206, 207, 208, 209, 210, 211, 212, 213, 214, 215, 216, 217, 218, 219, 220, 221, 222, 223, 224, 225, 226, 227, 228, 229, 230, 231, 232, 233, 234, 235, 236,237,238,239,240,241,242,243,244,245,246,247,248,249,250,251,252,253,254, 255, 256, 257, 258, 259, 260, 261, 262, 263, 264, 265, 266, 267, 268, 269, 270, 271, 272, 273, 274,275,276,277,278,279,280,281,282,283,284,285,286,287,288,289,290,291,292, 293, 294, 295, 296, 297, 298, 299, 300, 301, 302, 303, 304, 305, 306, 307, 308, 309, 310, 311, 312,313,314,315,316,317,318,319,320,321,322,323,324,325,326,327,328,329,330, 331,332,333,334,335,336,337,338,339,340,341,342,343,344,345,346,347,348,349, 350,351,352,353,354,355,356,357,358,359,360,361,362,363,364,365,366,367,368, 369,370,371,372,373,374,375,376,377,378,379,380,381,382,383,384,385,386,387, 388, 389, 390, 391, 392, 393, 394, 395, 396, 397, 398, 399, 400, 401, 402, 403, 404, 405, 406, 407,408,409,410,411,412,413,414,415,416,417,418,419,420,421,422,423,424,425, 426, 427, 428, 429, 430, 431, 432)

 $END_GROUP = BAND_BIN$

END_OBJECT = QUBE END

OBJECT = HISTORY

```
END OBJECT = HISTORY
```

Here follows the detached label of the file containing the housekeeping information related to the IR qube with the filename *VIR_IR_1A_1_369819195_2.QUB*. The file with the housekeeping information is named "*VIR_IR_1A_1_369819195_HK_2.TAB*".

```
= "PDS3"
PDS VERSION ID
DATA SET ID
                             = "DAWN-A-VIR-2-EDR-IR-VESTA-SPECTRA-V1.0"
                            vik_IR_1A_1_36981:
= "ENGINEERING_DATA"
= "02"
                             = "VIR IR 1A 1 369819195 HK"
PRODUCT ID
PRODUCT TYPE
PRODUCT_VERSION ID
PRODUCT CREATION TIME
                             = 2014-01-02T14:26:40.300
RECORD TYPE
                             = FIXED LENGTH
RECORD BYTES
                             = 288
FILE RECORDS
START TIME
                              = 2011-09-20T19:32:08.774
STOP TIME
                              = 2011-09-20T19:42:18.516
SPACECRAFT CLOCK START COUNT = "1/369819194.8588"
SPACECRAFT CLOCK STOP COUNT = "1/369819804.6010"
INSTRUMENT HOST NAME
                             = "DAWN"
                           = "DAWN"
= "VESTA TRANSFER TO HAMO (VTH)"
= "4 VESTA"
= "VISIBLE AND INFRARED SPECTROMETER"
= "VIR"
INSTRUMENT_HOST_ID
MISSION PHASE NAME
TARGET NAME
INSTRUMENT_NAME
INSTRUMENT ID
                              = ""
DESCRIPTION
^TABLE
                              = "VIR IR 1A 1 369819195 HK 2.TAB"
                              = TABLE
OBJECT
  INTERCHANGE_FORMAT
                              = ASCII
  ROWS
                              = 62
                              = 33
  COLUMNS
  ROW BYTES
                              = 288
  DESCRIPTION
  OBJECT
                              = COLUMN
                              = "VERSION, TYPE, SECONDARY HEADER FLAG"
    NAME
    COLUMN NUMBER
                              = 1
                              = "N/A"
    UNIT
    DATA TYPE
                              = ASCII INTEGER
    START BYTE
   BYTES
                              = ""
   DESCRIPTION
  END OBJECT
                              = COLUMN
  OBJECT
                              = COLUMN
                              = "APID"
    NAME
   COLUMN_NUMBER
                              = 2
                              = "N/A"
    UNIT
    DATA TYPE
                             = ASCII INTEGER
    START BYTE
                              = 4
    BYTES
                               = 3
```

```
= ""
 DESCRIPTION
END OBJECT
                        = COLUMN
OBJECT
                        = COLUMN
                        = "PACKET SEQUENCE CONTROL"
 NAME
                        = 3
 COLUMN_NUMBER
                       = "N/A"
 UNIT
 DATA TYPE
                       = ASCII_INTEGER
                        = 8
 START BYTE
                        = 5
 BYTES
                        = ""
 DESCRIPTION
END OBJECT
                        = COLUMN
OBJECT
                        = COLUMN
                        = "PACKETS LENGTH"
 NAME
 COLUMN_NUMBER
                        = "N/A"
 UNIT
 DATA TYPE
                        = ASCII INTEGER
 START_BYTE
                        = 14
 BYTES
                         = ""
 DESCRIPTION
END OBJECT
                        = COLUMN
                       = COLUMN
OBJECT
 NAME
                        = "SCET TIME (CLOCK)"
 COLUMN_NUMBER
                      = 5
= "N/A"
 UNIT
 DATA TYPE
                       = ASCII REAL
 START BYTE
                        = 19
 BYTES
                        = 12
 DESCRIPTION
                        = ""
                        = COLUMN
END OBJECT
                       = COLUMN
OBJECT
                       = "FRAME NUMBER"
 NAME
 COLUMN_NUMBER
                      = 6
                       = "N/A"
 UNIT
 DATA TYPE
                       = ASCII INTEGER
 START BYTE
                        = 34
 BYTES
                       = 3
                        = ""
 DESCRIPTION
                        = COLUMN
END OBJECT
                      = COLUMN
= "FRAME COUNT"
OBJECT
 NAME
 COLUMN_NUMBER
                       = 7
                       = "N/A"
 UNIT
 DATA TYPE
                       = ASCII INTEGER
 START BYTE
                        = 38
                        = 3
 BYTES
                        = ""
 DESCRIPTION
                        = COLUMN
END OBJECT
                       = COLUMN
OBJECT
                       = "SUBFRAME COUNT"
 NAME
                        = 8
 COLUMN NUMBER
                        = "N/A"
 UNIT
 DATA TYPE
                        = ASCII_INTEGER
                        = 42
 START BYTE
                       = 2
 BYTES
                        = ""
 DESCRIPTION
                    -
= COLUMN
END OBJECT
```

```
OBJECT
                          = COLUMN
                         = "PACKETS COUNT"
 NAME
 COLUMN NUMBER
                         = 9
                        = "N/A"
 UNIT
                        = ASCII_INTEGER
= 45
 DATA TYPE
 START BYTE
                         = 2
 BYTES
                         = ""
 DESCRIPTION
                         = COLUMN
END OBJECT
OBJECT
                          = COLUMN
                          = "SHUTTER STATUS"
 NAME
 COLUMN_NUMBER
                          = 10
                          = "N/A"
 UNIT
 DATA TYPE
                          = CHARACTER
 START_BYTE
                          = 48
 BYTES
                          = 8
                         = ""
 DESCRIPTION
                          = COLUMN
END OBJECT
OBJECT
                          = COLUMN
 NAME
                          = "CHANNEL ID"
 COLUMN_NUMBER
                          = 11
                         = "N/A"
 UNIT
                        = CHARACTER
 DATA TYPE
 START_BYTE
                        = 57
                        = 3
 BYTES
 DESCRIPTION
                          = ""
END OBJECT
                         = COLUMN
OBJECT
                         = COLUMN
                         = "COMPRESSION MODE"
 NAME
 COLUMN_NUMBER
                        = 12
                        = "N/A"
 UNIT
                        = CHARACTER
= 61
= 20
 DATA TYPE
 DATA_TYPE
START_BYTE
 BYTES
                         = ""
 DESCRIPTION
                         = COLUMN
END OBJECT
                        = COLUMN
= "SPECTRAL RANGE"
OBJECT
 NAME
 COLUMN_NUMBER = 13
UNIT = "N/A"
 UNIT
                        = CHARACTER
= 82
 DATA_TYPE
START_BYTE
                        = 24
 DESCRIPTION
                         = ""
END OBJECT
                         = COLUMN
                        = COLUMN
= "CURRENT MODE"
OBJECT
 NAME
 COLUMN_NUMBER
                         = 14
                         = "N/A"
 UNIT
 DATA TYPE
                        = CHARACTER
 DATA_TYPE
START_BYTE
                        = 107
                         = 12
 BYTES
                         = ""
 DESCRIPTION
END_OBJECT
                         = COLUMN
                       = COLUMN
= "CURRENT SUBMODE"
OBJECT
 NAME
 COLUMN NUMBER
                          = 15
```

UNIT	=	"N/A"
DATA TYPE	_	CHARACTER
START BYTE	=	120
BYTES	=	14
DESCRIPTION	=	11 11
END OBJECT	=	COLUMN
_		
OBJECT	=	COLUMN
NAME	=	"IR EXPO"
COLUMN NUMBER	=	16
UNIT	=	"S"
DATA TYPE	=	ASCII REAL
START BYTE		135
BYTES	=	10
DESCRIPTION	=	" "
END OBJECT	=	COLUMN
_		
OBJECT	=	COLUMN
NAME	=	"IR TEMP"
COLUMN NUMBER		17
UNIT		"K"
DATA TYPE		ASCII REAL
START BYTE		146
BYTES		10
DESCRIPTION		""
END OBJECT		COLUMN
END_ODOLO1		COLOIN
OBJECT	=	COLUMN
NAME		"CCD EXPO"
COLUMN NUMBER		18
UNIT		"S"
DATA TYPE		ASCII REAL
START BYTE		157
BYTES		10
DESCRIPTION		""
END OBJECT		COLUMN
END_ODGEC1		СОДОГИ
OBJECT	_	COLUMN
NAME		"CCD TEMP"
COLUMN NUMBER	_	19
UNIT	_	"K"
DATA TYPE		ASCII REAL
START BYTE		168
_		10
BYTES		11 11
DESCRIPTION END OF FEET		COLUMN
END_OBJECT	_	COLUMN
OD TECT	_	COLUMN
OBJECT		"MIRROR SIN"
NAME		MIRROR SIN
COLUMN_NUMBER		
UNIT		"DIMENSIONLESS"
DATA_TYPE		ASCII_REAL
START_BYTE		179
BYTES		10
DESCRIPTION		
END_OBJECT	=	COLUMN
OD TEOM		COLUMN
OBJECT		COLUMN
NAME		"MIRROR COS"
COLUMN_NUMBER		21
UNIT		"DIMENSIONLESS"
DATA_TYPE		ASCII_REAL
START_BYTE	=	190

BYTES	= 10
DESCRIPTION	= ""
END OBJECT	= COLUMN
OBJECT	= COLUMN
NAME	= "SPECT TEMP"
COLUMN NUMBER	= 22
UNIT	= "K"
DATA TYPE	
	= ASCII_REAL = 201
START_BYTE BYTES	= 10
	= ""
DESCRIPTION	= COLUMN
END_OBJECT	- COLOMN
OD TECH	- COLUMNI
OBJECT	= COLUMN = "TELE TEMP"
NAME	
COLUMN_NUMBER	= 23
UNIT	= "K"
DATA_TYPE	= ASCII_REAL
START_BYTE	= 212
BYTES	= 10
DESCRIPTION	= ""
END_OBJECT	= COLUMN
OBJECT	= COLUMN
NAME	= "COLD TIP TEMP"
COLUMN_NUMBER	= 24
UNIT	= "K"
DATA_TYPE	= ASCII_REAL
START_BYTE	= 223
BYTES	= 10
DESCRIPTION	= ""
END_OBJECT	= COLUMN
_	
OBJECT	= COLUMN
NAME	= "RADIATOR TEMP"
COLUMN NUMBER	= 25
UNIT	= "K"
DATA TYPE	= ASCII_REAL
START BYTE	= 234
BYTES	= 10
DESCRIPTION	= ""
END OBJECT	= COLUMN
OBJECT	= COLUMN
NAME	= "SU MOTOR CURR"
COLUMN NUMBER	= 26
UNIT	= "A"
DATA TYPE	= ASCII REAL
START BYTE	= 245
BYTES	= 10
	= ""
DESCRIPTION	
END_OBJECT	= COLUMN
	- COLLIMNI
OBJECT	= COLUMN
NAME	= "LEDGE TEMP"
COLUMN_NUMBER	= 27
UNIT	= "K"
DATA_TYPE	= ASCII_REAL
START_BYTE	= 256
BYTES	= 10
DESCRIPTION	= ""
EINIA (AD LECOT	
END_OBJECT	= COLUMN

OBJECT		COLUMN
NAME	=	"START NOISY BITS"
COLUMN NUMBER	=	28
UNIT	=	"N/A"
DATA_TYPE		ASCII_INTEGER
START_BYTE	=	267
BYTES	=	2
DESCRIPTION	=	" "
END OBJECT	_	COLUMN
END_OBOEC1	_	COLOMN
OBJECT		COLUMN
NAME	=	"END NOISY BITS"
COLUMN NUMBER	=	29
UNIT		"N/A"
DATA_TYPE		ASCII_INTEGER
START_BYTE	=	270
BYTES	=	2
DESCRIPTION	=	" "
END OBJECT	_	COLUMN
END_ODGECT		СОДОНИ
OBJECT		COLUMN
NAME	=	"CR ROW"
COLUMN NUMBER	=	30
UNIT		"N/A"
DATA_TYPE		ASCII_INTEGER
START_BYTE	=	273
BYTES	=	2
DESCRIPTION	=	" "
END OBJECT	=	COLUMN
		COHOLIN
OD TROE		COLUMBI
OBJECT		COLUMN
NAME	=	"NOF NOISY BITS"
COLUMN NUMBER	=	31
UNIT	=	"N/A"
DATA TYPE		ASCII INTEGER
_		276
START_BYTE		
BYTES	=	2
DESCRIPTION	=	" "
END OBJECT	=	COLUMN
_		
OBJECT	_	COLUMN
NAME	=	"SUBFRAME DATA"
COLUMN NUMBER	=	32
UNIT	=	"N/A"
DATA TYPE		ASCII INTEGER
		279
START_BYTE		
BYTES	=	5
DESCRIPTION	=	" "
END OBJECT	=	COLUMN
OB TECH	_	COLLIMNI
OBJECT		COLUMN
NAME		"SEQ STEP"
COLUMN_NUMBER		33
UNIT	=	"N/A"
DATA TYPE		ASCII INTEGER
_		285
START_BYTE		
BYTES		2
DESCRIPTION	=	""
END OBJECT	=	COLUMN
END OBJECT		TABLE
END		

Data Product Labels: RDR data

Here follows the detached label of the RDR gube called: VIR IR 1B 1 369819195 2.QUB

```
PDS VERSION ID = PDS3
LABEL REVISION NOTE = "MTC 11-10-2011"
/* Dataset and Product Information */
DATA SET NAME = "DAWN VIR CAL (RDR) VESTA INFRARED SPECTRA V1.0"
DATA SET ID = "DAWN-A-VIR-3-RDR-IR-VESTA-SPECTRA-V1.0"
PRODUCT ID = "VIR IR 1B 1 369819195"
PRODUCT TYPE = RDR
PRODUCER FULL NAME = "A. CORADINI"
PRODUCER INSTITUTION NAME = "ISTITUTO NAZIONALE DI ASTROFISICA"
PRODUCT CREATION TIME = 2014-02-04T10:28:31.476
PRODUCT VERSION ID = "02"
/* File Information */
RECORD TYPE = FIXED LENGTH
RECORD_BYTES = 512
FILE \overline{RECORDS} = 49
LABEL RECORDS = 48
/* Time Information */
START TIME = 2011-09-20T19:32:08.774
STOP \overline{\text{TIME}} = 2011-09-20T19:42:18.516
IMAGE MID TIME = 2011-09-20T19:37:13.645
SPACECRAFT_CLOCK START COUNT = "1/369819194.8588"
SPACECRAFT CLOCK STOP COUNT = "1/369819804.6010"
/* Mission description parameters */
INSTRUMENT HOST NAME = "DAWN"
INSTRUMENT_HOST ID = "DAWN"
MISSION PHASE NAME = "VESTA TRANSFER TO HAMO (VTH)"
/* Instrument description parameters */
INSTRUMENT NAME = "VISIBLE AND INFRARED SPECTROMETER"
INSTRUMENT ID = "VIR"
INSTRUMENT TYPE = "IMAGING SPECTROMETER"
\overline{\text{DESCRIPTION}} = "Geometrical data use the Claudia Double-Prime
coordinate system. For further information please refer to the coordinate
system document in the Document directory"
/* Celestial Geometry
                                                              */
RIGHT ASCENSION
                                  = 294.982 <degrees>
                                 = -45.862 <degrees>
DECLINATION
                                 = 212.773 <degrees>
TWIST ANGLE
CELESTIAL NORTH CLOCK ANGLE
                                = 327.227 <degrees>
                                  = (0.18145,
OUATERNION
                                      -0.06296,
                                      -0.92459,
                                       0.32901)
QUATERNION DESC
     Above parameters are calculated at the center time of the observation
     which is 2011-09-20T19:37:13.645. The quaternion has the form:
     w, x, y, z (i.e. SPICE format)."
                                                              * /
/* Solar geometry
                             = 341460541.0 <km>
SPACECRAFT SOLAR DISTANCE
SC SUN_POSITION_VECTOR
                                 = (-282638804.9 < km >,
                                       162420911.9 <km>,
```

```
101636875.2 <km>)
 SC SUN VELOCITY VECTOR
                                                                                                  = (-12.248 < km/s)
                                                                                                                  -15.261 < km/s >,
                                                                                                                     -4.342 < km/s > )
                                                                                                                                                                                         */
  /* SPICE Kernels
                                                                                                  = "DAWN VTH R02.TM"
 SPICE FILE NAME
                                                                                                   = "4 VESTA"
 TARGET NAME
 TARGET TYPE
                                                                                                     = "ASTEROID"
  /* COORDINATE SYSTEM
                                                                                                                                                                                         * /
 COORDINATE_SYSTEM_NAME
                                                                                                = "VESTA FIXED"
  COORDINATE_SYSTEM_CENTER NAME = "4 VESTA"
  /* Geometry in "VESTA FIXED" coordinates from SPICE
                                                                                                                                                                                     * /
 SUB_SPACECRAFT_LATITUDE = -4.168 <degrees>
SUB_SPACECRAFT_LONGITUDE = 254.994 <degrees>
SUB_SPACECRAFT_AZIMUTH = 139.951 <degrees>
SPACECRAFT_ALTITUDE = 667.1 < km>
TARGET_CENTER_DISTANCE = 947.3 < km>
SC_TARGET_POSITION_VECTOR = ( 317.0 < km -650.3 < km -65
                                                                                                                                        317.0 <km>,
                                                                                                                                       -650.3 < km >,
                                                                                                                                       -612.8 < km > )
                                                                                                  = ( 0.053 < km/s >,
 SC TARGET VELOCITY VECTOR
                                                                                                                     -0.073 < km/s >,
                                                                                                                        0.101 < km/s > )
                                                                                    = 147.408 <degrees>
= -27.351 <degrees>
= 287.585 <degrees>
 LOCAL_HOUR ANGLE
 LOCAL_HOUR_ANGLE
SUB_SOLAR_LATITUDE
SUB_SOLAR_LONGITUDE
 SUB SOLAR AZIMUTH
                                                                                                  = 108.928 <degrees>
  /* Illumination
                                                                                                                                                                                        * /
 INCIDENCE ANGLE
                                                                                                 = 31.075 <degrees>
 EMISSION ANGLE
                                                                                                  = 16.426 <degrees>
 PHASE ANGLE
                                                                                                   = 40.769 <degrees>
SLANT_DISTANCE = 673.1 <km>
MINIMUM_LATITUDE = -17.882 <degrees>
CENTER_LATITUDE = -11.818 <degrees>
MAXIMUM_LATITUDE = -6.141 <degrees>
WESTERNMOST_LONGITUDE = 263.691 <degrees>
CENTER_LONGITUDE = 254.711 <degrees>
EASTERNMOST_LONGITUDE = 245.728 <degrees>
HORIZONTAL_PIXEL_SCALE = 168.286 <m/pixel>
VERTICAL_PIXEL_SCALE = 168.286 <m/pixel>
NORTH_AZIMUTH = 136.862 <degrees>
  /* Image parameters
                                                                                                                                                                                        */
 ORBIT NUMBER
                                                                                                   = "N/A"
  /* Data description parameters */
 PROCESSING LEVEL ID = "3"
  DATA QUALITY ID = "1"
  DATA QUALITY DESC = "0:INCOMPLETE; 1:COMPLETE"
 TELEMETRY_SOURCE_ID = "EGSE"
 CHANNEL_ID = "IR"
 SOFTWARE VERSION ID = "VIR Calibration 2.0"
  /* Instrument status */
  INSTRUMENT MODE ID = "S H SPE H SPA F"
```

```
INSTRUMENT MODE DESC =
 "S H SPE H SPA F: Science, high spectral high spatial, Full slit
  S H SPE L SPA F: Science, high spectral low spatial, Full slit
  S H SPE L SPA F SUM: Science, high spectral low spatial, Summing
  S L SPE H SPA F: Science, Low spectral high spatial, Full slit
  S L SPE L SPA F: Science, Low spectral low spatial, Full slit
  S L SPE L SPA F SUM: Science, Low spectral low spatial, Summing
  S H SPE H SPA Q: Science, high spectral high spatial, Quarter slit
  S L SPE H SPA Q: Science, low spectral high spatial, Quarter slit
  S H SPE L SPA F MEA: Science, high spectral low spatial, Meaning
  S L SPE L SPA F MEA: Science, low spectral low spatial, Meaning
  C H SPE H SPA F: Calibration, high spectral high spatial, Full slit
  C H SPE L SPA F: Calibration, high spectral low spatial, Full slit
  SPARE: CALIBRATION Spare
  C L SPE H SPA F: Calibration, low spectral high spatial, Full slit
   L SPE L SPA F: Calibration, low spectral low spatial, Full slit
   _H_SPE_H_SPA_Q: Calibration, high spectral high spatial, Quarter slit
   _L_SPE_H_SPA_Q: Calibration, low spectral high spatial, Quarter slit"
ENCODING TYPE = "N/A"
SCAN MODE ID = "4"
DAWN: SCAN PARAMETER = (-3.7, -3.7, 4500, 60)
SCAN PARAMETER DESC = ("SCAN START ANGLE", "SCAN STOP ANGLE",
"SCAN STEP ANGLE", "SCAN STEP NUMBER")
DAWN:SCAN_PARAMETER_UNIT = ("DEGREES", "DEGREES", "DEGREES", "DIMENSIONLESS")
FRAME_PARAMETER = (\overline{0}.7, 1, 10, 59)
FRAME PARAMETER DESC = ("EXPOSURE_DURATION", "FRAME_SUMMING",
"EXTERNAL REPETITION TIME", "DARK ACQUISITION RATE")
DAWN: FRAME PARAMETER UNIT = ("S", "DIMENSIONLESS", "S", "DIMENSIONLESS")
DAWN: VIR IR START X POSITION=1
DAWN:VIR_IR_START_Y_POSITION=7
MAXIMUM INSTRUMENT TEMPERATURE = (80.5, 138.6, 138.6, 74.6)
INSTRUMENT TEMPERATURE POINT = ("FOCAL PLANE", "TELESCOPE", "SPECTROMETER",
"CRYOCOOLER")
DAWN: INSTRUMENT TEMPERATURE UNIT = ("K", "K", "K", "K")
PHOTOMETRIC CORRECTION TYPE = "NONE"
/* Pointers to first record of objects in file */
^{\text{HISTORY}} = 49
OBJECT = HISTORY
END OBJECT = HISTORY
^QUBE = "VIR IR 1B 1 369819195 2.QUB"
NOTE = "ITF used for this file is DAWN VIR IR RESP V1.DAT"
/* Description of the object contained in the file */
OBJECT = QUBE
     Standard cube Keywords */
AXES = 3
 AXIS NAME = (BAND, SAMPLE, LINE)
CORE ITEMS= (432, 256, 60)
 CORE ITEM BYTES = 4
 CORE ITEM TYPE = "IEEE REAL"
 CORE BASE = 0.0
 CORE MULTIPLIER = 1.0
 CORE VALID MINIMUM = 0
 CORE NULL = -32768
 CORE LOW_REPR_SATURATION = -32767
 CORE LOW INSTR SATURATION = -32767
 CORE HIGH REPR SATURATION = -32767
 CORE HIGH INSTR SATURATION = -32767
 CORE NAME = "SPECTRAL RADIANCE"
 CORE UNIT = "W/(m**2*sr*micron)"
```

```
Suffix definition */
      SUFFIX BYTES = 4
      SUFFIX ITEMS =
                                                                                                                                                                          0,
                                                                                                                                         0,
                                                                                                                                                                                                                  0)
/* Spectral axis description */
                          GROUP = BAND BIN
                         BAND BIN CENTER =
 (1.021, 1.030, 1.040, 1.049, 1.059, 1.068, 1.078, 1.087, 1.096, 1.106, 1.115, 1.125,
1.134,1.144,1.153,1.163,1.172,1.182,1.191,1.200,1.210,1.219,1.229,1.238,
1.248,1.257,1.267,1.276,1.286,1.295,1.305,1.314,1.323,1.333,1.342,1.352,
1.361,1.371,1.380,1.390,1.399,1.409,1.418,1.428,1.437,1.446,1.456,1.465,
1.475,1.484,1.494,1.503,1.513,1.522,1.532,1.541,1.550,1.560,1.569,1.579,
1.588, 1.598, 1.607, 1.617, 1.626, 1.636, 1.645, 1.655, 1.664, 1.673, 1.683, 1.692,
1.702, 1.711, 1.721, 1.730, 1.740, 1.749, 1.759, 1.768, 1.777, 1.787, 1.796, 1.806,
1.815, 1.825, 1.834, 1.844, 1.853, 1.863, 1.872, 1.882, 1.891, 1.900, 1.910, 1.919,
1.929, 1.938, 1.948, 1.957, 1.967, 1.976, 1.986, 1.995, 2.005, 2.014, 2.023, 2.033,
2.042, 2.052, 2.061, 2.071, 2.080, 2.090, 2.099, 2.109, 2.118, 2.127, 2.137, 2.146,
2.156, 2.165, 2.175, 2.184, 2.194, 2.203, 2.213, 2.222, 2.232, 2.241, 2.250, 2.260,
2.269, 2.279, 2.288, 2.298, 2.307, 2.317, 2.326, 2.336, 2.345, 2.355, 2.364, 2.373,
2.383,2.392,2.402,2.411,2.421,2.430,2.440,2.449,2.459,2.468,2.477,2.487,
2.496, 2.506, 2.515, 2.525, 2.534, 2.544, 2.553, 2.563, 2.572, 2.582, 2.591, 2.600,
2.610, 2.619, 2.629, 2.638, 2.648, 2.657, 2.667, 2.676, 2.686, 2.695, 2.705, 2.714,
2.723,2.733,2.742,2.752,2.761,2.771,2.780,2.790,2.799,2.809,2.818,2.827,
2.837, 2.846, 2.856, 2.865, 2.875, 2.884, 2.894, 2.903, 2.913, 2.922, 2.932, 2.941,
2.950, 2.960, 2.969, 2.979, 2.988, 2.998, 3.007, 3.017, 3.026, 3.036, 3.045, 3.055,
3.064,3.073,3.083,3.092,3.102,3.111,3.121,3.130,3.140,3.149,3.159,3.168,
3.177,3.187,3.196,3.206,3.215,3.225,3.234,3.244,3.253,3.263,3.272,3.282,
3.291,3.300,3.310,3.319,3.329,3.338,3.348,3.357,3.367,3.376,3.386,3.395,
3.405, 3.414, 3.423, 3.433, 3.442, 3.452, 3.461, 3.471, 3.480, 3.490, 3.499, 3.509,
3.518,3.527,3.537,3.546,3.556,3.565,3.575,3.584,3.594,3.603,3.613,3.622,
3.632,3.641,3.650,3.660,3.669,3.679,3.688,3.698,3.707,3.717,3.726,3.736,
3.745,3.754,3.764,3.773,3.783,3.792,3.802,3.811,3.821,3.830,3.840,3.849,
3.859,3.868,3.877,3.887,3.896,3.906,3.915,3.925,3.934,3.944,3.953,3.963,
3.972,3.982,3.991,4.000,4.010,4.019,4.029,4.038,4.048,4.057,4.067,4.076,
4.086, 4.095, 4.104, 4.114, 4.123, 4.133, 4.142, 4.152, 4.161, 4.171, 4.180, 4.190,
4.199, 4.209, 4.218, 4.227, 4.237, 4.246, 4.256, 4.265, 4.275, 4.284, 4.294, 4.303,
4.313, 4.322, 4.332, 4.341, 4.350, 4.360, 4.369, 4.379, 4.388, 4.398, 4.407, 4.417,
4.426, 4.436, 4.445, 4.454, 4.464, 4.473, 4.483, 4.492, 4.502, 4.511, 4.521, 4.530,
4.540, 4.549, 4.559, 4.568, 4.577, 4.587, 4.596, 4.606, 4.615, 4.625, 4.634, 4.644,
4.653, 4.663, 4.672, 4.682, 4.691, 4.700, 4.710, 4.719, 4.729, 4.738, 4.748, 4.757,
4.767, 4.776, 4.786, 4.795, 4.804, 4.814, 4.823, 4.833, 4.842, 4.852, 4.861, 4.871,
4.880, 4.890, 4.899, 4.909, 4.918, 4.927, 4.937, 4.946, 4.956, 4.965, 4.975, 4.984,
4.994,5.003,5.013,5.022,5.032,5.041,5.050,5.060,5.069,5.079,5.088,5.098)
                                       BAND BIN WIDTH
 (0.0140, 0.0140, 0.0140, 0.0140, 0.0140, 0.0140, 0.0140, 0.0140, 0.0140, 0.0140, 0.0139,
0.0139,0.0139,0.0139,0.0139,0.0139,0.0139,0.0139,0.0139,0.0139,0.0139,0.0139,
0.0139,0.0139,0.0139,0.0139,0.0139,0.0139,0.0139,0.0139,0.0138,0.0138,0.0138,
0.0138, 0.0138, 0.0138, 0.0138, 0.0138, 0.0138, 0.0138, 0.0137, 0.0137, 0.0137, 0.0137, 0.0137, 0.0137, 0.0137, 0.0137, 0.0137, 0.0137, 0.0137, 0.0137, 0.0137, 0.0137, 0.0137, 0.0137, 0.0137, 0.0137, 0.0137, 0.0137, 0.0137, 0.0137, 0.0137, 0.0137, 0.0137, 0.0137, 0.0137, 0.0137, 0.0137, 0.0137, 0.0137, 0.0137, 0.0137, 0.0137, 0.0137, 0.0137, 0.0137, 0.0137, 0.0137, 0.0137, 0.0137, 0.0137, 0.0137, 0.0137, 0.0137, 0.0137, 0.0137, 0.0137, 0.0137, 0.0137, 0.0137, 0.0137, 0.0137, 0.0137, 0.0137, 0.0137, 0.0137, 0.0137, 0.0137, 0.0137, 0.0137, 0.0137, 0.0137, 0.0137, 0.0137, 0.0137, 0.0137, 0.0137, 0.0137, 0.0137, 0.0137, 0.0137, 0.0137, 0.0137, 0.0137, 0.0137, 0.0137, 0.0137, 0.0137, 0.0137, 0.0137, 0.0137, 0.0137, 0.0137, 0.0137, 0.0137, 0.0137, 0.0137, 0.0137, 0.0137, 0.0137, 0.0137, 0.0137, 0.0137, 0.0137, 0.0137, 0.0137, 0.0137, 0.0137, 0.0137, 0.0137, 0.0137, 0.0137, 0.0137, 0.0137, 0.0137, 0.0137, 0.0137, 0.0137, 0.0137, 0.0137, 0.0137, 0.0137, 0.0137, 0.0137, 0.0137, 0.0137, 0.0137, 0.0137, 0.0137, 0.0137, 0.0137, 0.0137, 0.0137, 0.0137, 0.0137, 0.0137, 0.0137, 0.0137, 0.0137, 0.0137, 0.0137, 0.0137, 0.0137, 0.0137, 0.0137, 0.0137, 0.0137, 0.0137, 0.0137, 0.0137, 0.0137, 0.0137, 0.0137, 0.0137, 0.0137, 0.0137, 0.0137, 0.0137, 0.0137, 0.0137, 0.0137, 0.0137, 0.0137, 0.0137, 0.0137, 0.0137, 0.0137, 0.0137, 0.0137, 0.0137, 0.0137, 0.0137, 0.0137, 0.0137, 0.0137, 0.0137, 0.0137, 0.0137, 0.0137, 0.0137, 0.0137, 0.0137, 0.0137, 0.0137, 0.0137, 0.0137, 0.0137, 0.0137, 0.0137, 0.0137, 0.0137, 0.0137, 0.0137, 0.0137, 0.0137, 0.0137, 0.0137, 0.0137, 0.0137, 0.0137, 0.0137, 0.0137, 0.0137, 0.0137, 0.0137, 0.0137, 0.0137, 0.0137, 0.0137, 0.0137, 0.0137, 0.0137, 0.0137, 0.0137, 0.0137, 0.0137, 0.0137, 0.0137, 0.0137, 0.0137, 0.0137, 0.0137, 0.0137, 0.0137, 0.0137, 0.0137, 0.0137, 0.0137, 0.0137, 0.0137, 0.0137, 0.0137, 0.0137, 0.0137, 0.0137, 0.0137, 0.0137, 0.0137, 0.0137, 0.0137, 0.0137, 0.0137, 0.0137, 0.0137, 0.0137, 0.0137, 0.0137, 0.0137, 0.0137, 0.0137, 0.0137, 0.0137, 0.0137, 0.0137, 0.0137, 0.0137, 0.0137, 0.01
0.0137, 0.0137, 0.0137, 0.0137, 0.0137, 0.0136, 0.0136, 0.0136, 0.0136, 0.0136, 0.0136, 0.0136, 0.0136, 0.0136, 0.0136, 0.0136, 0.0136, 0.0136, 0.0136, 0.0136, 0.0136, 0.0136, 0.0136, 0.0136, 0.0136, 0.0136, 0.0136, 0.0136, 0.0136, 0.0136, 0.0136, 0.0136, 0.0136, 0.0136, 0.0136, 0.0136, 0.0136, 0.0136, 0.0136, 0.0136, 0.0136, 0.0136, 0.0136, 0.0136, 0.0136, 0.0136, 0.0136, 0.0136, 0.0136, 0.0136, 0.0136, 0.0136, 0.0136, 0.0136, 0.0136, 0.0136, 0.0136, 0.0136, 0.0136, 0.0136, 0.0136, 0.0136, 0.0136, 0.0136, 0.0136, 0.0136, 0.0136, 0.0136, 0.0136, 0.0136, 0.0136, 0.0136, 0.0136, 0.0136, 0.0136, 0.0136, 0.0136, 0.0136, 0.0136, 0.0136, 0.0136, 0.0136, 0.0136, 0.0136, 0.0136, 0.0136, 0.0136, 0.0136, 0.0136, 0.0136, 0.0136, 0.0136, 0.0136, 0.0136, 0.0136, 0.0136, 0.0136, 0.0136, 0.0136, 0.0136, 0.0136, 0.0136, 0.0136, 0.0136, 0.0136, 0.0136, 0.0136, 0.0136, 0.0136, 0.0136, 0.0136, 0.0136, 0.0136, 0.0136, 0.0136, 0.0136, 0.0136, 0.0136, 0.0136, 0.0136, 0.0136, 0.0136, 0.0136, 0.0136, 0.0136, 0.0136, 0.0136, 0.0136, 0.0136, 0.0136, 0.0136, 0.0136, 0.0136, 0.0136, 0.0136, 0.0136, 0.0136, 0.0136, 0.0136, 0.0136, 0.0136, 0.0136, 0.0136, 0.0136, 0.0136, 0.0136, 0.0136, 0.0136, 0.0136, 0.0136, 0.0136, 0.0136, 0.0136, 0.0136, 0.0136, 0.0136, 0.0136, 0.0136, 0.0136, 0.0136, 0.0136, 0.0136, 0.0136, 0.0136, 0.0136, 0.0136, 0.0136, 0.0136, 0.0136, 0.0136, 0.0136, 0.0136, 0.0136, 0.0136, 0.0136, 0.0136, 0.0136, 0.0136, 0.0136, 0.0136, 0.0136, 0.0136, 0.0136, 0.0136, 0.0136, 0.0136, 0.0136, 0.0136, 0.0136, 0.0136, 0.0136, 0.0136, 0.0136, 0.0136, 0.0136, 0.0136, 0.0136, 0.0136, 0.0136, 0.0136, 0.0136, 0.0136, 0.0136, 0.0136, 0.0136, 0.0136, 0.0136, 0.0136, 0.0136, 0.0136, 0.0136, 0.0136, 0.0136, 0.0136, 0.0136, 0.0136, 0.0136, 0.0136, 0.0136, 0.0136, 0.0136, 0.0136, 0.0136, 0.0136, 0.0136, 0.0136, 0.0136, 0.0136, 0.0136, 0.0136, 0.0136, 0.0136, 0.0136, 0.0136, 0.0136, 0.0136, 0.0136, 0.0136, 0.0136, 0.0136, 0.0136, 0.0136, 0.0136, 0.0136, 0.0136, 0.0136, 0.0136, 0.0136, 0.0136, 0.0136, 0.0136, 0.0136, 0.0136, 0.0136, 0.0136, 0.01
0.0136, 0.0135, 0.0135, 0.0135, 0.0135, 0.0135, 0.0135, 0.0135, 0.0135, 0.0134, 0.0134, 0.0134, 0.0134, 0.0134, 0.0134, 0.0134, 0.0134, 0.0134, 0.0134, 0.0134, 0.0134, 0.0134, 0.0134, 0.0134, 0.0134, 0.0134, 0.0134, 0.0134, 0.0134, 0.0134, 0.0134, 0.0134, 0.0134, 0.0134, 0.0134, 0.0134, 0.0134, 0.0134, 0.0134, 0.0134, 0.0134, 0.0134, 0.0134, 0.0134, 0.0134, 0.0134, 0.0134, 0.0134, 0.0134, 0.0134, 0.0134, 0.0134, 0.0134, 0.0134, 0.0134, 0.0134, 0.0134, 0.0134, 0.0134, 0.0134, 0.0134, 0.0134, 0.0134, 0.0134, 0.0134, 0.0134, 0.0134, 0.0134, 0.0134, 0.0134, 0.0134, 0.0134, 0.0134, 0.0134, 0.0134, 0.0134, 0.0134, 0.0134, 0.0134, 0.0134, 0.0134, 0.0134, 0.0134, 0.0134, 0.0134, 0.0134, 0.0134, 0.0134, 0.0134, 0.0134, 0.0134, 0.0134, 0.0134, 0.0134, 0.0134, 0.0134, 0.0134, 0.0134, 0.0134, 0.0134, 0.0134, 0.0134, 0.0134, 0.0134, 0.0134, 0.0134, 0.0134, 0.0134, 0.0134, 0.0134, 0.0134, 0.0134, 0.0134, 0.0134, 0.0134, 0.0134, 0.0134, 0.0134, 0.0134, 0.0134, 0.0134, 0.0134, 0.0134, 0.0134, 0.0134, 0.0134, 0.0134, 0.0134, 0.0134, 0.0134, 0.0134, 0.0134, 0.0134, 0.0134, 0.0134, 0.0134, 0.0134, 0.0134, 0.0134, 0.0134, 0.0134, 0.0134, 0.0134, 0.0134, 0.0134, 0.0134, 0.0134, 0.0134, 0.0134, 0.0134, 0.0134, 0.0134, 0.0134, 0.0134, 0.0134, 0.0134, 0.0134, 0.0134, 0.0134, 0.0134, 0.0134, 0.0134, 0.0134, 0.0134, 0.0134, 0.0134, 0.0134, 0.0134, 0.0134, 0.0134, 0.0134, 0.0134, 0.0134, 0.0134, 0.0134, 0.0134, 0.0134, 0.0134, 0.0134, 0.0134, 0.0134, 0.0134, 0.0134, 0.0134, 0.0134, 0.0134, 0.0134, 0.0134, 0.0134, 0.0134, 0.0134, 0.0134, 0.0134, 0.0134, 0.0134, 0.0134, 0.0134, 0.0134, 0.0134, 0.0134, 0.0134, 0.0134, 0.0134, 0.0134, 0.0134, 0.0134, 0.0134, 0.0134, 0.0134, 0.0134, 0.0134, 0.0134, 0.0134, 0.0134, 0.0134, 0.0134, 0.0134, 0.0134, 0.0134, 0.0134, 0.0134, 0.0134, 0.0134, 0.0134, 0.0134, 0.0134, 0.0134, 0.0134, 0.0134, 0.0134, 0.0134, 0.0134, 0.0134, 0.0134, 0.0134, 0.0134, 0.0134, 0.0134, 0.0134, 0.0134, 0.0134, 0.0134, 0.0134, 0.0134, 0.0144, 0.0144, 0.0144, 0.0144, 0.0144, 0.0144, 0.0144, 0.0144, 0.0144, 0.0144, 0.0144, 0.01
0.0134, 0.0134, 0.0134, 0.0134, 0.0133, 0.0133, 0.0133, 0.0133, 0.0133, 0.0133, 0.0133, 0.0132, 0.0133, 0.0133, 0.0133, 0.0133, 0.0133, 0.0133, 0.0133, 0.0133, 0.0133, 0.0133, 0.0133, 0.0133, 0.0133, 0.0133, 0.0133, 0.0133, 0.0133, 0.0133, 0.0133, 0.0133, 0.0133, 0.0133, 0.0133, 0.0133, 0.0133, 0.0133, 0.0133, 0.0133, 0.0133, 0.0133, 0.0133, 0.0133, 0.0133, 0.0133, 0.0133, 0.0133, 0.0133, 0.0133, 0.0133, 0.0133, 0.0133, 0.0133, 0.0133, 0.0133, 0.0133, 0.0133, 0.0133, 0.0133, 0.0133, 0.0133, 0.0133, 0.0133, 0.0133, 0.0133, 0.0133, 0.0133, 0.0133, 0.0133, 0.0133, 0.0133, 0.0133, 0.0133, 0.0133, 0.0133, 0.0133, 0.0133, 0.0133, 0.0133, 0.0133, 0.0133, 0.0133, 0.0133, 0.0133, 0.0133, 0.0133, 0.0133, 0.0133, 0.0133, 0.0133, 0.0133, 0.0133, 0.0133, 0.0133, 0.0133, 0.0133, 0.0133, 0.0133, 0.0133, 0.0133, 0.0133, 0.0133, 0.0133, 0.0133, 0.0133, 0.0133, 0.0133, 0.0133, 0.0133, 0.0133, 0.0133, 0.0133, 0.0133, 0.0133, 0.0133, 0.0133, 0.0133, 0.0133, 0.0133, 0.0133, 0.0133, 0.0133, 0.0133, 0.0133, 0.0133, 0.0133, 0.0133, 0.0133, 0.0133, 0.0133, 0.0133, 0.0133, 0.0133, 0.0133, 0.0133, 0.0133, 0.0133, 0.0133, 0.0133, 0.0133, 0.0133, 0.0133, 0.0133, 0.0133, 0.0133, 0.0133, 0.0133, 0.0133, 0.0133, 0.0133, 0.0133, 0.0133, 0.0133, 0.0133, 0.0133, 0.0133, 0.0133, 0.0133, 0.0133, 0.0133, 0.0133, 0.0133, 0.0133, 0.0133, 0.0133, 0.0133, 0.0133, 0.0133, 0.0133, 0.0133, 0.0133, 0.0133, 0.0133, 0.0133, 0.0133, 0.0133, 0.0133, 0.0133, 0.0133, 0.0133, 0.0133, 0.0133, 0.0133, 0.0133, 0.0133, 0.0133, 0.0133, 0.0133, 0.0133, 0.0133, 0.0133, 0.0133, 0.0133, 0.0133, 0.0133, 0.0133, 0.0133, 0.0133, 0.0133, 0.0133, 0.0133, 0.0133, 0.0133, 0.0133, 0.0133, 0.0133, 0.0133, 0.0133, 0.0133, 0.0133, 0.0133, 0.0133, 0.0133, 0.0133, 0.0133, 0.0133, 0.0133, 0.0133, 0.0133, 0.0133, 0.0133, 0.0133, 0.0133, 0.0133, 0.0133, 0.0133, 0.0133, 0.0133, 0.0133, 0.0133, 0.0133, 0.0133, 0.0133, 0.0133, 0.0133, 0.0133, 0.0133, 0.0133, 0.0133, 0.0133, 0.0133, 0.0133, 0.0133, 0.0133, 0.0133, 0.0133, 0.0133, 0.0133, 0.0133, 0.0133, 0.0133, 0.0133, 0.0133, 0.0133, 0.01
0.0132, 0.0132, 0.0132, 0.0132, 0.0132, 0.0131, 0.0131, 0.0131, 0.0131, 0.0131, 0.0131, 0.0131, 0.0131, 0.0131, 0.0131, 0.0131, 0.0131, 0.0131, 0.0131, 0.0131, 0.0131, 0.0131, 0.0131, 0.0131, 0.0131, 0.0131, 0.0131, 0.0131, 0.0131, 0.0131, 0.0131, 0.0131, 0.0131, 0.0131, 0.0131, 0.0131, 0.0131, 0.0131, 0.0131, 0.0131, 0.0131, 0.0131, 0.0131, 0.0131, 0.0131, 0.0131, 0.0131, 0.0131, 0.0131, 0.0131, 0.0131, 0.0131, 0.0131, 0.0131, 0.0131, 0.0131, 0.0131, 0.0131, 0.0131, 0.0131, 0.0131, 0.0131, 0.0131, 0.0131, 0.0131, 0.0131, 0.0131, 0.0131, 0.0131, 0.0131, 0.0131, 0.0131, 0.0131, 0.0131, 0.0131, 0.0131, 0.0131, 0.0131, 0.0131, 0.0131, 0.0131, 0.0131, 0.0131, 0.0131, 0.0131, 0.0131, 0.0131, 0.0131, 0.0131, 0.0131, 0.0131, 0.0131, 0.0131, 0.0131, 0.0131, 0.0131, 0.0131, 0.0131, 0.0131, 0.0131, 0.0131, 0.0131, 0.0131, 0.0131, 0.0131, 0.0131, 0.0131, 0.0131, 0.0131, 0.0131, 0.0131, 0.0131, 0.0131, 0.0131, 0.0131, 0.0131, 0.0131, 0.0131, 0.0131, 0.0131, 0.0131, 0.0131, 0.0131, 0.0131, 0.0131, 0.0131, 0.0131, 0.0131, 0.0131, 0.0131, 0.0131, 0.0131, 0.0131, 0.0131, 0.0131, 0.0131, 0.0131, 0.0131, 0.0131, 0.0131, 0.0131, 0.0131, 0.0131, 0.0131, 0.0131, 0.0131, 0.0131, 0.0131, 0.0131, 0.0131, 0.0131, 0.0131, 0.0131, 0.0131, 0.0131, 0.0131, 0.0131, 0.0131, 0.0131, 0.0131, 0.0131, 0.0131, 0.0131, 0.0131, 0.0131, 0.0131, 0.0131, 0.0131, 0.0131, 0.0131, 0.0131, 0.0131, 0.0131, 0.0131, 0.0131, 0.0131, 0.0131, 0.0131, 0.0131, 0.0131, 0.0131, 0.0131, 0.0131, 0.0131, 0.0131, 0.0131, 0.0131, 0.0131, 0.0131, 0.0131, 0.0131, 0.0131, 0.0131, 0.0131, 0.0131, 0.0131, 0.0131, 0.0131, 0.0131, 0.0131, 0.0131, 0.0131, 0.0131, 0.0131, 0.0131, 0.0131, 0.0131, 0.0131, 0.0131, 0.0131, 0.0131, 0.0131, 0.0131, 0.0131, 0.0131, 0.0131, 0.0131, 0.0131, 0.0131, 0.0131, 0.0131, 0.0131, 0.0131, 0.0131, 0.0131, 0.0131, 0.0131, 0.0131, 0.0131, 0.0131, 0.0131, 0.0131, 0.0131, 0.0131, 0.0131, 0.0131, 0.0131, 0.0131, 0.0131, 0.0131, 0.0131, 0.0131, 0.0131, 0.0131, 0.0131, 0.0131, 0.0131, 0.0131, 0.0131, 0.0131, 0.0131, 0.0131, 0.0131, 0.0131, 0.0131, 0.01
0.0130, 0.0130, 0.0130, 0.0130, 0.0130, 0.0129, 0.0129, 0.0129, 0.0129, 0.0129, 0.0129, 0.0129, 0.0129, 0.0129, 0.0129, 0.0129, 0.0129, 0.0129, 0.0129, 0.0129, 0.0129, 0.0129, 0.0129, 0.0129, 0.0129, 0.0129, 0.0129, 0.0129, 0.0129, 0.0129, 0.0129, 0.0129, 0.0129, 0.0129, 0.0129, 0.0129, 0.0129, 0.0129, 0.0129, 0.0129, 0.0129, 0.0129, 0.0129, 0.0129, 0.0129, 0.0129, 0.0129, 0.0129, 0.0129, 0.0129, 0.0129, 0.0129, 0.0129, 0.0129, 0.0129, 0.0129, 0.0129, 0.0129, 0.0129, 0.0129, 0.0129, 0.0129, 0.0129, 0.0129, 0.0129, 0.0129, 0.0129, 0.0129, 0.0129, 0.0129, 0.0129, 0.0129, 0.0129, 0.0129, 0.0129, 0.0129, 0.0129, 0.0129, 0.0129, 0.0129, 0.0129, 0.0129, 0.0129, 0.0129, 0.0129, 0.0129, 0.0129, 0.0129, 0.0129, 0.0129, 0.0129, 0.0129, 0.0129, 0.0129, 0.0129, 0.0129, 0.0129, 0.0129, 0.0129, 0.0129, 0.0129, 0.0129, 0.0129, 0.0129, 0.0129, 0.0129, 0.0129, 0.0129, 0.0129, 0.0129, 0.0129, 0.0129, 0.0129, 0.0129, 0.0129, 0.0129, 0.0129, 0.0129, 0.0129, 0.0129, 0.0129, 0.0129, 0.0129, 0.0129, 0.0129, 0.0129, 0.0129, 0.0129, 0.0129, 0.0129, 0.0129, 0.0129, 0.0129, 0.0129, 0.0129, 0.0129, 0.0129, 0.0129, 0.0129, 0.0129, 0.0129, 0.0129, 0.0129, 0.0129, 0.0129, 0.0129, 0.0129, 0.0129, 0.0129, 0.0129, 0.0129, 0.0129, 0.0129, 0.0129, 0.0129, 0.0129, 0.0129, 0.0129, 0.0129, 0.0129, 0.0129, 0.0129, 0.0129, 0.0129, 0.0129, 0.0129, 0.0129, 0.0129, 0.0129, 0.0129, 0.0129, 0.0129, 0.0129, 0.0129, 0.0129, 0.0129, 0.0129, 0.0129, 0.0129, 0.0129, 0.0129, 0.0129, 0.0129, 0.0129, 0.0129, 0.0129, 0.0129, 0.0129, 0.0129, 0.0129, 0.0129, 0.0129, 0.0129, 0.0129, 0.0129, 0.0129, 0.0129, 0.0129, 0.0129, 0.0129, 0.0129, 0.0129, 0.0129, 0.0129, 0.0129, 0.0129, 0.0129, 0.0129, 0.0129, 0.0129, 0.0129, 0.0129, 0.0129, 0.0129, 0.0129, 0.0129, 0.0129, 0.0129, 0.0129, 0.0129, 0.0129, 0.0129, 0.0129, 0.0129, 0.0129, 0.0129, 0.0129, 0.0129, 0.0129, 0.0129, 0.0129, 0.0129, 0.0129, 0.0129, 0.0129, 0.0129, 0.0129, 0.0129, 0.0129, 0.0129, 0.0129, 0.0129, 0.0129, 0.0129, 0.0129, 0.0129, 0.0129, 0.0129, 0.0129, 0.0129, 0.0129, 0.0129, 0.0129, 0.0129, 0.0129, 0.01
0.0128, 0.0128, 0.0128, 0.0128, 0.0128, 0.0128, 0.0128, 0.0127, 0.0127, 0.0127, 0.0127, 0.0127, 0.0127, 0.0127, 0.0127, 0.0127, 0.0127, 0.0127, 0.0127, 0.0127, 0.0127, 0.0127, 0.0127, 0.0127, 0.0127, 0.0127, 0.0127, 0.0127, 0.0127, 0.0127, 0.0127, 0.0127, 0.0127, 0.0127, 0.0127, 0.0127, 0.0127, 0.0127, 0.0127, 0.0127, 0.0127, 0.0127, 0.0127, 0.0127, 0.0127, 0.0127, 0.0127, 0.0127, 0.0127, 0.0127, 0.0127, 0.0127, 0.0127, 0.0127, 0.0127, 0.0127, 0.0127, 0.0127, 0.0127, 0.0127, 0.0127, 0.0127, 0.0127, 0.0127, 0.0127, 0.0127, 0.0127, 0.0127, 0.0127, 0.0127, 0.0127, 0.0127, 0.0127, 0.0127, 0.0127, 0.0127, 0.0127, 0.0127, 0.0127, 0.0127, 0.0127, 0.0127, 0.0127, 0.0127, 0.0127, 0.0127, 0.0127, 0.0127, 0.0127, 0.0127, 0.0127, 0.0127, 0.0127, 0.0127, 0.0127, 0.0127, 0.0127, 0.0127, 0.0127, 0.0127, 0.0127, 0.0127, 0.0127, 0.0127, 0.0127, 0.0127, 0.0127, 0.0127, 0.0127, 0.0127, 0.0127, 0.0127, 0.0127, 0.0127, 0.0127, 0.0127, 0.0127, 0.0127, 0.0127, 0.0127, 0.0127, 0.0127, 0.0127, 0.0127, 0.0127, 0.0127, 0.0127, 0.0127, 0.0127, 0.0127, 0.0127, 0.0127, 0.0127, 0.0127, 0.0127, 0.0127, 0.0127, 0.0127, 0.0127, 0.0127, 0.0127, 0.0127, 0.0127, 0.0127, 0.0127, 0.0127, 0.0127, 0.0127, 0.0127, 0.0127, 0.0127, 0.0127, 0.0127, 0.0127, 0.0127, 0.0127, 0.0127, 0.0127, 0.0127, 0.0127, 0.0127, 0.0127, 0.0127, 0.0127, 0.0127, 0.0127, 0.0127, 0.0127, 0.0127, 0.0127, 0.0127, 0.0127, 0.0127, 0.0127, 0.0127, 0.0127, 0.0127, 0.0127, 0.0127, 0.0127, 0.0127, 0.0127, 0.0127, 0.0127, 0.0127, 0.0127, 0.0127, 0.0127, 0.0127, 0.0127, 0.0127, 0.0127, 0.0127, 0.0127, 0.0127, 0.0127, 0.0127, 0.0127, 0.0127, 0.0127, 0.0127, 0.0127, 0.0127, 0.0127, 0.0127, 0.0127, 0.0127, 0.0127, 0.0127, 0.0127, 0.0127, 0.0127, 0.0127, 0.0127, 0.0127, 0.0127, 0.0127, 0.0127, 0.0127, 0.0127, 0.0127, 0.0127, 0.0127, 0.0127, 0.0127, 0.0127, 0.0127, 0.0127, 0.0127, 0.0127, 0.0127, 0.0127, 0.0127, 0.0127, 0.0127, 0.0127, 0.0127, 0.0127, 0.0127, 0.0127, 0.0127, 0.0127, 0.0127, 0.0127, 0.0127, 0.0127, 0.0127, 0.0127, 0.0127, 0.0127, 0.0127, 0.0127, 0.0127, 0.0127, 0.0127, 0.01
0.0126, 0.0126, 0.0126, 0.0126, 0.0126, 0.0126, 0.0125, 0.0125, 0.0125, 0.0125, 0.0125, 0.0125, 0.0125, 0.0125, 0.0125, 0.0125, 0.0125, 0.0125, 0.0125, 0.0125, 0.0125, 0.0125, 0.0125, 0.0125, 0.0125, 0.0125, 0.0125, 0.0125, 0.0125, 0.0125, 0.0125, 0.0125, 0.0125, 0.0125, 0.0125, 0.0125, 0.0125, 0.0125, 0.0125, 0.0125, 0.0125, 0.0125, 0.0125, 0.0125, 0.0125, 0.0125, 0.0125, 0.0125, 0.0125, 0.0125, 0.0125, 0.0125, 0.0125, 0.0125, 0.0125, 0.0125, 0.0125, 0.0125, 0.0125, 0.0125, 0.0125, 0.0125, 0.0125, 0.0125, 0.0125, 0.0125, 0.0125, 0.0125, 0.0125, 0.0125, 0.0125, 0.0125, 0.0125, 0.0125, 0.0125, 0.0125, 0.0125, 0.0125, 0.0125, 0.0125, 0.0125, 0.0125, 0.0125, 0.0125, 0.0125, 0.0125, 0.0125, 0.0125, 0.0125, 0.0125, 0.0125, 0.0125, 0.0125, 0.0125, 0.0125, 0.0125, 0.0125, 0.0125, 0.0125, 0.0125, 0.0125, 0.0125, 0.0125, 0.0125, 0.0125, 0.0125, 0.0125, 0.0125, 0.0125, 0.0125, 0.0125, 0.0125, 0.0125, 0.0125, 0.0125, 0.0125, 0.0125, 0.0125, 0.0125, 0.0125, 0.0125, 0.0125, 0.0125, 0.0125, 0.0125, 0.0125, 0.0125, 0.0125, 0.0125, 0.0125, 0.0125, 0.0125, 0.0125, 0.0125, 0.0125, 0.0125, 0.0125, 0.0125, 0.0125, 0.0125, 0.0125, 0.0125, 0.0125, 0.0125, 0.0125, 0.0125, 0.0125, 0.0125, 0.0125, 0.0125, 0.0125, 0.0125, 0.0125, 0.0125, 0.0125, 0.0125, 0.0125, 0.0125, 0.0125, 0.0125, 0.0125, 0.0125, 0.0125, 0.0125, 0.0125, 0.0125, 0.0125, 0.0125, 0.0125, 0.0125, 0.0125, 0.0125, 0.0125, 0.0125, 0.0125, 0.0125, 0.0125, 0.0125, 0.0125, 0.0125, 0.0125, 0.0125, 0.0125, 0.0125, 0.0125, 0.0125, 0.0125, 0.0125, 0.0125, 0.0125, 0.0125, 0.0125, 0.0125, 0.0125, 0.0125, 0.0125, 0.0125, 0.0125, 0.0125, 0.0125, 0.0125, 0.0125, 0.0125, 0.0125, 0.0125, 0.0125, 0.0125, 0.0125, 0.0125, 0.0125, 0.0125, 0.0125, 0.0125, 0.0125, 0.0125, 0.0125, 0.0125, 0.0125, 0.0125, 0.0125, 0.0125, 0.0125, 0.0125, 0.0125, 0.0125, 0.0125, 0.0125, 0.0125, 0.0125, 0.0125, 0.0125, 0.0125, 0.0125, 0.0125, 0.0125, 0.0125, 0.0125, 0.0125, 0.0125, 0.0125, 0.0125, 0.0125, 0.0125, 0.0125, 0.0125, 0.0125, 0.0125, 0.0125, 0.0125, 0.0125, 0.0125, 0.0125, 0.0125, 0.0125, 0.0125, 0.01
0.0125, 0.0124, 0.0124, 0.0124, 0.0124, 0.0124, 0.0124, 0.0123, 0.0123, 0.0123, 0.0123, 0.0123, 0.0123, 0.0123, 0.0123, 0.0123, 0.0123, 0.0123, 0.0123, 0.0123, 0.0123, 0.0123, 0.0123, 0.0123, 0.0123, 0.0123, 0.0123, 0.0123, 0.0123, 0.0123, 0.0123, 0.0123, 0.0123, 0.0123, 0.0123, 0.0123, 0.0123, 0.0123, 0.0123, 0.0123, 0.0123, 0.0123, 0.0123, 0.0123, 0.0123, 0.0123, 0.0123, 0.0123, 0.0123, 0.0123, 0.0123, 0.0123, 0.0123, 0.0123, 0.0123, 0.0123, 0.0123, 0.0123, 0.0123, 0.0123, 0.0123, 0.0123, 0.0123, 0.0123, 0.0123, 0.0123, 0.0123, 0.0123, 0.0123, 0.0123, 0.0123, 0.0123, 0.0123, 0.0123, 0.0123, 0.0123, 0.0123, 0.0123, 0.0123, 0.0123, 0.0123, 0.0123, 0.0123, 0.0123, 0.0123, 0.0123, 0.0123, 0.0123, 0.0123, 0.0123, 0.0123, 0.0123, 0.0123, 0.0123, 0.0123, 0.0123, 0.0123, 0.0123, 0.0123, 0.0123, 0.0123, 0.0123, 0.0123, 0.0123, 0.0123, 0.0123, 0.0123, 0.0123, 0.0123, 0.0123, 0.0123, 0.0123, 0.0123, 0.0123, 0.0123, 0.0123, 0.0123, 0.0123, 0.0123, 0.0123, 0.0123, 0.0123, 0.0123, 0.0123, 0.0123, 0.0123, 0.0123, 0.0123, 0.0123, 0.0123, 0.0123, 0.0123, 0.0123, 0.0123, 0.0123, 0.0123, 0.0123, 0.0123, 0.0123, 0.0123, 0.0123, 0.0123, 0.0123, 0.0123, 0.0123, 0.0123, 0.0123, 0.0123, 0.0123, 0.0123, 0.0123, 0.0123, 0.0123, 0.0123, 0.0123, 0.0123, 0.0123, 0.0123, 0.0123, 0.0123, 0.0123, 0.0123, 0.0123, 0.0123, 0.0123, 0.0123, 0.0123, 0.0123, 0.0123, 0.0123, 0.0123, 0.0123, 0.0123, 0.0123, 0.0123, 0.0123, 0.0123, 0.0123, 0.0123, 0.0123, 0.0123, 0.0123, 0.0123, 0.0123, 0.0123, 0.0123, 0.0123, 0.0123, 0.0123, 0.0123, 0.0123, 0.0123, 0.0123, 0.0123, 0.0123, 0.0123, 0.0123, 0.0123, 0.0123, 0.0123, 0.0123, 0.0123, 0.0123, 0.0123, 0.0123, 0.0123, 0.0123, 0.0123, 0.0123, 0.0123, 0.0123, 0.0123, 0.0123, 0.0123, 0.0123, 0.0123, 0.0123, 0.0123, 0.0123, 0.0123, 0.0123, 0.0123, 0.0123, 0.0123, 0.0123, 0.0123, 0.0123, 0.0123, 0.0123, 0.0123, 0.0123, 0.0123, 0.0123, 0.0123, 0.0123, 0.0123, 0.0123, 0.0123, 0.0123, 0.0123, 0.0123, 0.0123, 0.0123, 0.0123, 0.0123, 0.0123, 0.0123, 0.0123, 0.0123, 0.0123, 0.0123, 0.0123, 0.0123, 0.0123, 0.0123, 0.01
0.0123, 0.0123, 0.0122, 0.0122, 0.0122, 0.0122, 0.0122, 0.0122, 0.0121, 0.0121, 0.0121, 0.0121, 0.0121, 0.0121, 0.0121, 0.0121, 0.0121, 0.0121, 0.0121, 0.0121, 0.0121, 0.0121, 0.0121, 0.0121, 0.0121, 0.0121, 0.0121, 0.0121, 0.0121, 0.0121, 0.0121, 0.0121, 0.0121, 0.0121, 0.0121, 0.0121, 0.0121, 0.0121, 0.0121, 0.0121, 0.0121, 0.0121, 0.0121, 0.0121, 0.0121, 0.0121, 0.0121, 0.0121, 0.0121, 0.0121, 0.0121, 0.0121, 0.0121, 0.0121, 0.0121, 0.0121, 0.0121, 0.0121, 0.0121, 0.0121, 0.0121, 0.0121, 0.0121, 0.0121, 0.0121, 0.0121, 0.0121, 0.0121, 0.0121, 0.0121, 0.0121, 0.0121, 0.0121, 0.0121, 0.0121, 0.0121, 0.0121, 0.0121, 0.0121, 0.0121, 0.0121, 0.0121, 0.0121, 0.0121, 0.0121, 0.0121, 0.0121, 0.0121, 0.0121, 0.0121, 0.0121, 0.0121, 0.0121, 0.0121, 0.0121, 0.0121, 0.0121, 0.0121, 0.0121, 0.0121, 0.0121, 0.0121, 0.0121, 0.0121, 0.0121, 0.0121, 0.0121, 0.0121, 0.0121, 0.0121, 0.0121, 0.0121, 0.0121, 0.0121, 0.0121, 0.0121, 0.0121, 0.0121, 0.0121, 0.0121, 0.0121, 0.0121, 0.0121, 0.0121, 0.0121, 0.0121, 0.0121, 0.0121, 0.0121, 0.0121, 0.0121, 0.0121, 0.0121, 0.0121, 0.0121, 0.0121, 0.0121, 0.0121, 0.0121, 0.0121, 0.0121, 0.0121, 0.0121, 0.0121, 0.0121, 0.0121, 0.0121, 0.0121, 0.0121, 0.0121, 0.0121, 0.0121, 0.0121, 0.0121, 0.0121, 0.0121, 0.0121, 0.0121, 0.0121, 0.0121, 0.0121, 0.0121, 0.0121, 0.0121, 0.0121, 0.0121, 0.0121, 0.0121, 0.0121, 0.0121, 0.0121, 0.0121, 0.0121, 0.0121, 0.0121, 0.0121, 0.0121, 0.0121, 0.0121, 0.0121, 0.0121, 0.0121, 0.0121, 0.0121, 0.0121, 0.0121, 0.0121, 0.0121, 0.0121, 0.0121, 0.0121, 0.0121, 0.0121, 0.0121, 0.0121, 0.0121, 0.0121, 0.0121, 0.0121, 0.0121, 0.0121, 0.0121, 0.0121, 0.0121, 0.0121, 0.0121, 0.0121, 0.0121, 0.0121, 0.0121, 0.0121, 0.0121, 0.0121, 0.0121, 0.0121, 0.0121, 0.0121, 0.0121, 0.0121, 0.0121, 0.0121, 0.0121, 0.0121, 0.0121, 0.0121, 0.0121, 0.0121, 0.0121, 0.0121, 0.0121, 0.0121, 0.0121, 0.0121, 0.0121, 0.0121, 0.0121, 0.0121, 0.0121, 0.0121, 0.0121, 0.0121, 0.0121, 0.0121, 0.0121, 0.0121, 0.0121, 0.0121, 0.0121, 0.0121, 0.0121, 0.0121, 0.0121, 0.0121, 0.0121, 0.0121, 0.01
0.0121, 0.0121, 0.0121, 0.0121, 0.0120, 0.0120, 0.0120, 0.0120, 0.0120, 0.0120, 0.0120, 0.0120, 0.0120, 0.0120, 0.0120, 0.0120, 0.0120, 0.0120, 0.0120, 0.0120, 0.0120, 0.0120, 0.0120, 0.0120, 0.0120, 0.0120, 0.0120, 0.0120, 0.0120, 0.0120, 0.0120, 0.0120, 0.0120, 0.0120, 0.0120, 0.0120, 0.0120, 0.0120, 0.0120, 0.0120, 0.0120, 0.0120, 0.0120, 0.0120, 0.0120, 0.0120, 0.0120, 0.0120, 0.0120, 0.0120, 0.0120, 0.0120, 0.0120, 0.0120, 0.0120, 0.0120, 0.0120, 0.0120, 0.0120, 0.0120, 0.0120, 0.0120, 0.0120, 0.0120, 0.0120, 0.0120, 0.0120, 0.0120, 0.0120, 0.0120, 0.0120, 0.0120, 0.0120, 0.0120, 0.0120, 0.0120, 0.0120, 0.0120, 0.0120, 0.0120, 0.0120, 0.0120, 0.0120, 0.0120, 0.0120, 0.0120, 0.0120, 0.0120, 0.0120, 0.0120, 0.0120, 0.0120, 0.0120, 0.0120, 0.0120, 0.0120, 0.0120, 0.0120, 0.0120, 0.0120, 0.0120, 0.0120, 0.0120, 0.0120, 0.0120, 0.0120, 0.0120, 0.0120, 0.0120, 0.0120, 0.0120, 0.0120, 0.0120, 0.0120, 0.0120, 0.0120, 0.0120, 0.0120, 0.0120, 0.0120, 0.0120, 0.0120, 0.0120, 0.0120, 0.0120, 0.0120, 0.0120, 0.0120, 0.0120, 0.0120, 0.0120, 0.0120, 0.0120, 0.0120, 0.0120, 0.0120, 0.0120, 0.0120, 0.0120, 0.0120, 0.0120, 0.0120, 0.0120, 0.0120, 0.0120, 0.0120, 0.0120, 0.0120, 0.0120, 0.0120, 0.0120, 0.0120, 0.0120, 0.0120, 0.0120, 0.0120, 0.0120, 0.0120, 0.0120, 0.0120, 0.0120, 0.0120, 0.0120, 0.0120, 0.0120, 0.0120, 0.0120, 0.0120, 0.0120, 0.0120, 0.0120, 0.0120, 0.0120, 0.0120, 0.0120, 0.0120, 0.0120, 0.0120, 0.0120, 0.0120, 0.0120, 0.0120, 0.0120, 0.0120, 0.0120, 0.0120, 0.0120, 0.0120, 0.0120, 0.0120, 0.0120, 0.0120, 0.0120, 0.0120, 0.0120, 0.0120, 0.0120, 0.0120, 0.0120, 0.0120, 0.0120, 0.0120, 0.0120, 0.0120, 0.0120, 0.0120, 0.0120, 0.0120, 0.0120, 0.0120, 0.0120, 0.0120, 0.0120, 0.0120, 0.0120, 0.0120, 0.0120, 0.0120, 0.0120, 0.0120, 0.0120, 0.0120, 0.0120, 0.0120, 0.0120, 0.0120, 0.0120, 0.0120, 0.0120, 0.0120, 0.0120, 0.0120, 0.0120, 0.0120, 0.0120, 0.0120, 0.0120, 0.0120, 0.0120, 0.0120, 0.0120, 0.0120, 0.0120, 0.0120, 0.0120, 0.0120, 0.0120, 0.0120, 0.0120, 0.0120, 0.0120, 0.0120, 0.0120, 0.0120, 0.0120, 0.01
0.0119,0.0119,0.0119,0.0119,0.0119,0.0119,0.0119,0.0118,0.0118,0.0118,0.0118,
0.0118,0.0118,0.0118,0.0118,0.0118,0.0117,0.0117,0.0117,0.0117,0.0117,0.0117,
```

```
0.0117,0.0117,0.0117,0.0116,0.0116,0.0116,0.0116,0.0116,0.0116,0.0116,0.0116,0.0116,
0.0116, 0.0116, 0.0116, 0.0116, 0.0116, 0.0115, 0.0115, 0.0115, 0.0115, 0.0115, 0.0115, 0.0115, 0.0115, 0.0115, 0.0115, 0.0115, 0.0115, 0.0115, 0.0115, 0.0115, 0.0115, 0.0115, 0.0115, 0.0115, 0.0115, 0.0115, 0.0115, 0.0115, 0.0115, 0.0115, 0.0115, 0.0115, 0.0115, 0.0115, 0.0115, 0.0115, 0.0115, 0.0115, 0.0115, 0.0115, 0.0115, 0.0115, 0.0115, 0.0115, 0.0115, 0.0115, 0.0115, 0.0115, 0.0115, 0.0115, 0.0115, 0.0115, 0.0115, 0.0115, 0.0115, 0.0115, 0.0115, 0.0115, 0.0115, 0.0115, 0.0115, 0.0115, 0.0115, 0.0115, 0.0115, 0.0115, 0.0115, 0.0115, 0.0115, 0.0115, 0.0115, 0.0115, 0.0115, 0.0115, 0.0115, 0.0115, 0.0115, 0.0115, 0.0115, 0.0115, 0.0115, 0.0115, 0.0115, 0.0115, 0.0115, 0.0115, 0.0115, 0.0115, 0.0115, 0.0115, 0.0115, 0.0115, 0.0115, 0.0115, 0.0115, 0.0115, 0.0115, 0.0115, 0.0115, 0.0115, 0.0115, 0.0115, 0.0115, 0.0115, 0.0115, 0.0115, 0.0115, 0.0115, 0.0115, 0.0115, 0.0115, 0.0115, 0.0115, 0.0115, 0.0115, 0.0115, 0.0115, 0.0115, 0.0115, 0.0115, 0.0115, 0.0115, 0.0115, 0.0115, 0.0115, 0.0115, 0.0115, 0.0115, 0.0115, 0.0115, 0.0115, 0.0115, 0.0115, 0.0115, 0.0115, 0.0115, 0.0115, 0.0115, 0.0115, 0.0115, 0.0115, 0.0115, 0.0115, 0.0115, 0.0115, 0.0115, 0.0115, 0.0115, 0.0115, 0.0115, 0.0115, 0.0115, 0.0115, 0.0115, 0.0115, 0.0115, 0.0115, 0.0115, 0.0115, 0.0115, 0.0115, 0.0115, 0.0115, 0.0115, 0.0115, 0.0115, 0.0115, 0.0115, 0.0115, 0.0115, 0.0115, 0.0115, 0.0115, 0.0115, 0.0115, 0.0115, 0.0115, 0.0115, 0.0115, 0.0115, 0.0115, 0.0115, 0.0115, 0.0115, 0.0115, 0.0115, 0.0115, 0.0115, 0.0115, 0.0115, 0.0115, 0.0115, 0.0115, 0.0115, 0.0115, 0.0115, 0.0115, 0.0115, 0.0115, 0.0115, 0.0115, 0.0115, 0.0115, 0.0115, 0.0115, 0.0115, 0.0115, 0.0115, 0.0115, 0.0115, 0.0115, 0.0115, 0.0115, 0.0115, 0.0115, 0.0115, 0.0115, 0.0115, 0.0115, 0.0115, 0.0115, 0.0115, 0.0115, 0.0115, 0.0115, 0.0115, 0.0115, 0.0115, 0.0115, 0.0115, 0.0115, 0.0115, 0.0115, 0.0115, 0.0115, 0.0115, 0.0115, 0.0115, 0.0115, 0.0115, 0.0115, 0.0115, 0.0115, 0.0115, 0.015, 0.015, 0.015, 0.015, 0.015, 0.015, 0.015, 0.015, 0.015, 0.015, 0.015, 0.015, 0.015, 0
0.0115, 0.0115, 0.0115, 0.0115, 0.0115, 0.0115, 0.0115, 0.0115, 0.0115, 0.0115, 0.0115, 0.0115, 0.0115, 0.0115, 0.0115, 0.0115, 0.0115, 0.0115, 0.0115, 0.0115, 0.0115, 0.0115, 0.0115, 0.0115, 0.0115, 0.0115, 0.0115, 0.0115, 0.0115, 0.0115, 0.0115, 0.0115, 0.0115, 0.0115, 0.0115, 0.0115, 0.0115, 0.0115, 0.0115, 0.0115, 0.0115, 0.0115, 0.0115, 0.0115, 0.0115, 0.0115, 0.0115, 0.0115, 0.0115, 0.0115, 0.0115, 0.0115, 0.0115, 0.0115, 0.0115, 0.0115, 0.0115, 0.0115, 0.0115, 0.0115, 0.0115, 0.0115, 0.0115, 0.0115, 0.0115, 0.0115, 0.0115, 0.0115, 0.0115, 0.0115, 0.0115, 0.0115, 0.0115, 0.0115, 0.0115, 0.0115, 0.0115, 0.0115, 0.0115, 0.0115, 0.0115, 0.0115, 0.0115, 0.0115, 0.0115, 0.0115, 0.0115, 0.0115, 0.0115, 0.0115, 0.0115, 0.0115, 0.0115, 0.0115, 0.0115, 0.0115, 0.0115, 0.0115, 0.0115, 0.0115, 0.0115, 0.0115, 0.0115, 0.0115, 0.0115, 0.0115, 0.0115, 0.0115, 0.0115, 0.0115, 0.0115, 0.0115, 0.0115, 0.0115, 0.0115, 0.0115, 0.0115, 0.0115, 0.0115, 0.0115, 0.0115, 0.0115, 0.0115, 0.0115, 0.0115, 0.0115, 0.0115, 0.0115, 0.0115, 0.0115, 0.0115, 0.0115, 0.0115, 0.0115, 0.0115, 0.0115, 0.0115, 0.0115, 0.0115, 0.0115, 0.0115, 0.0115, 0.0115, 0.0115, 0.0115, 0.0115, 0.0115, 0.0115, 0.0115, 0.0115, 0.0115, 0.0115, 0.0115, 0.0115, 0.0115, 0.0115, 0.0115, 0.0115, 0.0115, 0.0115, 0.0115, 0.0115, 0.0115, 0.0115, 0.0115, 0.0115, 0.0115, 0.0115, 0.0115, 0.0115, 0.0115, 0.0115, 0.0115, 0.0115, 0.0115, 0.0115, 0.0115, 0.0115, 0.0115, 0.0115, 0.0115, 0.0115, 0.0115, 0.0115, 0.0115, 0.0115, 0.0115, 0.0115, 0.0115, 0.0115, 0.0115, 0.0115, 0.0115, 0.0115, 0.0115, 0.0115, 0.0115, 0.0115, 0.0115, 0.0115, 0.0115, 0.0115, 0.0115, 0.0115, 0.0115, 0.0115, 0.0115, 0.0115, 0.0115, 0.0115, 0.0115, 0.0115, 0.0115, 0.0115, 0.0115, 0.0115, 0.0115, 0.0115, 0.0115, 0.0115, 0.0115, 0.0115, 0.0115, 0.0115, 0.0115, 0.0115, 0.0115, 0.0115, 0.0115, 0.0115, 0.0115, 0.0115, 0.0115, 0.0115, 0.0115, 0.0115, 0.0115, 0.0115, 0.0115, 0.0115, 0.0115, 0.0115, 0.0115, 0.0115, 0.015, 0.015, 0.015, 0.015, 0.015, 0.015, 0.015, 0.015, 0.015, 0.015, 0.015, 0.015, 0.015, 0
0.0115, 0.0115, 0.0115, 0.0115, 0.0115, 0.0115, 0.0115, 0.0115, 0.0115, 0.0115, 0.0115, 0.0115, 0.0115, 0.0115, 0.0115, 0.0115, 0.0115, 0.0115, 0.0115, 0.0115, 0.0115, 0.0115, 0.0115, 0.0115, 0.0115, 0.0115, 0.0115, 0.0115, 0.0115, 0.0115, 0.0115, 0.0115, 0.0115, 0.0115, 0.0115, 0.0115, 0.0115, 0.0115, 0.0115, 0.0115, 0.0115, 0.0115, 0.0115, 0.0115, 0.0115, 0.0115, 0.0115, 0.0115, 0.0115, 0.0115, 0.0115, 0.0115, 0.0115, 0.0115, 0.0115, 0.0115, 0.0115, 0.0115, 0.0115, 0.0115, 0.0115, 0.0115, 0.0115, 0.0115, 0.0115, 0.0115, 0.0115, 0.0115, 0.0115, 0.0115, 0.0115, 0.0115, 0.0115, 0.0115, 0.0115, 0.0115, 0.0115, 0.0115, 0.0115, 0.0115, 0.0115, 0.0115, 0.0115, 0.0115, 0.0115, 0.0115, 0.0115, 0.0115, 0.0115, 0.0115, 0.0115, 0.0115, 0.0115, 0.0115, 0.0115, 0.0115, 0.0115, 0.0115, 0.0115, 0.0115, 0.0115, 0.0115, 0.0115, 0.0115, 0.0115, 0.0115, 0.0115, 0.0115, 0.0115, 0.0115, 0.0115, 0.0115, 0.0115, 0.0115, 0.0115, 0.0115, 0.0115, 0.0115, 0.0115, 0.0115, 0.0115, 0.0115, 0.0115, 0.0115, 0.0115, 0.0115, 0.0115, 0.0115, 0.0115, 0.0115, 0.0115, 0.0115, 0.0115, 0.0115, 0.0115, 0.0115, 0.0115, 0.0115, 0.0115, 0.0115, 0.0115, 0.0115, 0.0115, 0.0115, 0.0115, 0.0115, 0.0115, 0.0115, 0.0115, 0.0115, 0.0115, 0.0115, 0.0115, 0.0115, 0.0115, 0.0115, 0.0115, 0.0115, 0.0115, 0.0115, 0.0115, 0.0115, 0.0115, 0.0115, 0.0115, 0.0115, 0.0115, 0.0115, 0.0115, 0.0115, 0.0115, 0.0115, 0.0115, 0.0115, 0.0115, 0.0115, 0.0115, 0.0115, 0.0115, 0.0115, 0.0115, 0.0115, 0.0115, 0.0115, 0.0115, 0.0115, 0.0115, 0.0115, 0.0115, 0.0115, 0.0115, 0.0115, 0.0115, 0.0115, 0.0115, 0.0115, 0.0115, 0.0115, 0.0115, 0.0115, 0.0115, 0.0115, 0.0115, 0.0115, 0.0115, 0.0115, 0.0115, 0.0115, 0.0115, 0.0115, 0.0115, 0.0115, 0.0115, 0.0115, 0.0115, 0.0115, 0.0115, 0.0115, 0.0115, 0.0115, 0.0115, 0.0115, 0.0115, 0.0115, 0.0115, 0.0115, 0.0115, 0.0115, 0.0115, 0.0115, 0.0115, 0.0115, 0.0115, 0.0115, 0.0115, 0.0115, 0.0115, 0.0115, 0.0115, 0.0115, 0.0115, 0.0115, 0.0115, 0.0115, 0.015, 0.015, 0.015, 0.015, 0.015, 0.015, 0.015, 0.015, 0.015, 0.015, 0.015, 0.015, 0.015, 0
0.0115, 0.0115, 0.0115, 0.0115, 0.0115, 0.0115, 0.0115, 0.0115, 0.0115, 0.0115, 0.0115, 0.0115, 0.0115, 0.0115, 0.0115, 0.0115, 0.0115, 0.0115, 0.0115, 0.0115, 0.0115, 0.0115, 0.0115, 0.0115, 0.0115, 0.0115, 0.0115, 0.0115, 0.0115, 0.0115, 0.0115, 0.0115, 0.0115, 0.0115, 0.0115, 0.0115, 0.0115, 0.0115, 0.0115, 0.0115, 0.0115, 0.0115, 0.0115, 0.0115, 0.0115, 0.0115, 0.0115, 0.0115, 0.0115, 0.0115, 0.0115, 0.0115, 0.0115, 0.0115, 0.0115, 0.0115, 0.0115, 0.0115, 0.0115, 0.0115, 0.0115, 0.0115, 0.0115, 0.0115, 0.0115, 0.0115, 0.0115, 0.0115, 0.0115, 0.0115, 0.0115, 0.0115, 0.0115, 0.0115, 0.0115, 0.0115, 0.0115, 0.0115, 0.0115, 0.0115, 0.0115, 0.0115, 0.0115, 0.0115, 0.0115, 0.0115, 0.0115, 0.0115, 0.0115, 0.0115, 0.0115, 0.0115, 0.0115, 0.0115, 0.0115, 0.0115, 0.0115, 0.0115, 0.0115, 0.0115, 0.0115, 0.0115, 0.0115, 0.0115, 0.0115, 0.0115, 0.0115, 0.0115, 0.0115, 0.0115, 0.0115, 0.0115, 0.0115, 0.0115, 0.0115, 0.0115, 0.0115, 0.0115, 0.0115, 0.0115, 0.0115, 0.0115, 0.0115, 0.0115, 0.0115, 0.0115, 0.0115, 0.0115, 0.0115, 0.0115, 0.0115, 0.0115, 0.0115, 0.0115, 0.0115, 0.0115, 0.0115, 0.0115, 0.0115, 0.0115, 0.0115, 0.0115, 0.0115, 0.0115, 0.0115, 0.0115, 0.0115, 0.0115, 0.0115, 0.0115, 0.0115, 0.0115, 0.0115, 0.0115, 0.0115, 0.0115, 0.0115, 0.0115, 0.0115, 0.0115, 0.0115, 0.0115, 0.0115, 0.0115, 0.0115, 0.0115, 0.0115, 0.0115, 0.0115, 0.0115, 0.0115, 0.0115, 0.0115, 0.0115, 0.0115, 0.0115, 0.0115, 0.0115, 0.0115, 0.0115, 0.0115, 0.0115, 0.0115, 0.0115, 0.0115, 0.0115, 0.0115, 0.0115, 0.0115, 0.0115, 0.0115, 0.0115, 0.0115, 0.0115, 0.0115, 0.0115, 0.0115, 0.0115, 0.0115, 0.0115, 0.0115, 0.0115, 0.0115, 0.0115, 0.0115, 0.0115, 0.0115, 0.0115, 0.0115, 0.0115, 0.0115, 0.0115, 0.0115, 0.0115, 0.0115, 0.0115, 0.0115, 0.0115, 0.0115, 0.0115, 0.0115, 0.0115, 0.0115, 0.0115, 0.0115, 0.0115, 0.0115, 0.0115, 0.0115, 0.0115, 0.0115, 0.0115, 0.0115, 0.0115, 0.0115, 0.0115, 0.0115, 0.0115, 0.0115, 0.0115, 0.0115, 0.0115, 0.0115, 0.0115, 0.015, 0.015, 0.015, 0.015, 0.015, 0.015, 0.015, 0.015, 0.015, 0.015, 0.015, 0.015, 0.015, 0
0.0115, 0.0115, 0.0115, 0.0115, 0.0115, 0.0115, 0.0115, 0.0115, 0.0115, 0.0115, 0.0115, 0.0115, 0.0115, 0.0115, 0.0115, 0.0115, 0.0115, 0.0115, 0.0115, 0.0115, 0.0115, 0.0115, 0.0115, 0.0115, 0.0115, 0.0115, 0.0115, 0.0115, 0.0115, 0.0115, 0.0115, 0.0115, 0.0115, 0.0115, 0.0115, 0.0115, 0.0115, 0.0115, 0.0115, 0.0115, 0.0115, 0.0115, 0.0115, 0.0115, 0.0115, 0.0115, 0.0115, 0.0115, 0.0115, 0.0115, 0.0115, 0.0115, 0.0115, 0.0115, 0.0115, 0.0115, 0.0115, 0.0115, 0.0115, 0.0115, 0.0115, 0.0115, 0.0115, 0.0115, 0.0115, 0.0115, 0.0115, 0.0115, 0.0115, 0.0115, 0.0115, 0.0115, 0.0115, 0.0115, 0.0115, 0.0115, 0.0115, 0.0115, 0.0115, 0.0115, 0.0115, 0.0115, 0.0115, 0.0115, 0.0115, 0.0115, 0.0115, 0.0115, 0.0115, 0.0115, 0.0115, 0.0115, 0.0115, 0.0115, 0.0115, 0.0115, 0.0115, 0.0115, 0.0115, 0.0115, 0.0115, 0.0115, 0.0115, 0.0115, 0.0115, 0.0115, 0.0115, 0.0115, 0.0115, 0.0115, 0.0115, 0.0115, 0.0115, 0.0115, 0.0115, 0.0115, 0.0115, 0.0115, 0.0115, 0.0115, 0.0115, 0.0115, 0.0115, 0.0115, 0.0115, 0.0115, 0.0115, 0.0115, 0.0115, 0.0115, 0.0115, 0.0115, 0.0115, 0.0115, 0.0115, 0.0115, 0.0115, 0.0115, 0.0115, 0.0115, 0.0115, 0.0115, 0.0115, 0.0115, 0.0115, 0.0115, 0.0115, 0.0115, 0.0115, 0.0115, 0.0115, 0.0115, 0.0115, 0.0115, 0.0115, 0.0115, 0.0115, 0.0115, 0.0115, 0.0115, 0.0115, 0.0115, 0.0115, 0.0115, 0.0115, 0.0115, 0.0115, 0.0115, 0.0115, 0.0115, 0.0115, 0.0115, 0.0115, 0.0115, 0.0115, 0.0115, 0.0115, 0.0115, 0.0115, 0.0115, 0.0115, 0.0115, 0.0115, 0.0115, 0.0115, 0.0115, 0.0115, 0.0115, 0.0115, 0.0115, 0.0115, 0.0115, 0.0115, 0.0115, 0.0115, 0.0115, 0.0115, 0.0115, 0.0115, 0.0115, 0.0115, 0.0115, 0.0115, 0.0115, 0.0115, 0.0115, 0.0115, 0.0115, 0.0115, 0.0115, 0.0115, 0.0115, 0.0115, 0.0115, 0.0115, 0.0115, 0.0115, 0.0115, 0.0115, 0.0115, 0.0115, 0.0115, 0.0115, 0.0115, 0.0115, 0.0115, 0.0115, 0.0115, 0.0115, 0.0115, 0.0115, 0.0115, 0.0115, 0.0115, 0.0115, 0.0115, 0.0115, 0.0115, 0.0115, 0.0115, 0.0115, 0.0115, 0.0115, 0.0115, 0.015, 0.015, 0.015, 0.015, 0.015, 0.015, 0.015, 0.015, 0.015, 0.015, 0.015, 0.015, 0.015, 0
0.0115, 0.0116, 0.0116, 0.0116, 0.0116, 0.0116, 0.0116, 0.0116, 0.0116, 0.0116, 0.0116, 0.0116, 0.0116, 0.0116, 0.0116, 0.0116, 0.0116, 0.0116, 0.0116, 0.0116, 0.0116, 0.0116, 0.0116, 0.0116, 0.0116, 0.0116, 0.0116, 0.0116, 0.0116, 0.0116, 0.0116, 0.0116, 0.0116, 0.0116, 0.0116, 0.0116, 0.0116, 0.0116, 0.0116, 0.0116, 0.0116, 0.0116, 0.0116, 0.0116, 0.0116, 0.0116, 0.0116, 0.0116, 0.0116, 0.0116, 0.0116, 0.0116, 0.0116, 0.0116, 0.0116, 0.0116, 0.0116, 0.0116, 0.0116, 0.0116, 0.0116, 0.0116, 0.0116, 0.0116, 0.0116, 0.0116, 0.0116, 0.0116, 0.0116, 0.0116, 0.0116, 0.0116, 0.0116, 0.0116, 0.0116, 0.0116, 0.0116, 0.0116, 0.0116, 0.0116, 0.0116, 0.0116, 0.0116, 0.0116, 0.0116, 0.0116, 0.0116, 0.0116, 0.0116, 0.0116, 0.0116, 0.0116, 0.0116, 0.0116, 0.0116, 0.0116, 0.0116, 0.0116, 0.0116, 0.0116, 0.0116, 0.0116, 0.0116, 0.0116, 0.0116, 0.0116, 0.0116, 0.0116, 0.0116, 0.0116, 0.0116, 0.0116, 0.0116, 0.0116, 0.0116, 0.0116, 0.0116, 0.0116, 0.0116, 0.0116, 0.0116, 0.0116, 0.0116, 0.0116, 0.0116, 0.0116, 0.0116, 0.0116, 0.0116, 0.0116, 0.0116, 0.0116, 0.0116, 0.0116, 0.0116, 0.0116, 0.0116, 0.0116, 0.0116, 0.0116, 0.0116, 0.0116, 0.0116, 0.0116, 0.0116, 0.0116, 0.0116, 0.0116, 0.0116, 0.0116, 0.0116, 0.0116, 0.0116, 0.0116, 0.0116, 0.0116, 0.0116, 0.0116, 0.0116, 0.0116, 0.0116, 0.0116, 0.0116, 0.0116, 0.0116, 0.0116, 0.0116, 0.0116, 0.0116, 0.0116, 0.0116, 0.0116, 0.0116, 0.0116, 0.0116, 0.0116, 0.0116, 0.0116, 0.0116, 0.0116, 0.0116, 0.0116, 0.0116, 0.0116, 0.0116, 0.0116, 0.0116, 0.0116, 0.0116, 0.0116, 0.0116, 0.0116, 0.0116, 0.0116, 0.0116, 0.0116, 0.0116, 0.0116, 0.0116, 0.0116, 0.0116, 0.0116, 0.0116, 0.0116, 0.0116, 0.0116, 0.0116, 0.0116, 0.0116, 0.0116, 0.0116, 0.0116, 0.0116, 0.0116, 0.0116, 0.0116, 0.0116, 0.0116, 0.0116, 0.0116, 0.0116, 0.0116, 0.0116, 0.0116, 0.0116, 0.0116, 0.0116, 0.0116, 0.0116, 0.0116, 0.0116, 0.0116, 0.0116, 0.0116, 0.0116, 0.0116, 0.0116, 0.0116, 0.0116, 0.0116, 0.0116, 0.0116, 0.0116, 0.0116, 0.016, 0.016, 0.016, 0.016, 0.016, 0.016, 0.016, 0.016, 0.016, 0.016, 0.016, 0.016, 0.016, 0
0.0116, 0.0117, 0.0117, 0.0117, 0.0117, 0.0117, 0.0117, 0.0117, 0.0117, 0.0117, 0.0117, 0.0118, 0.0117, 0.0117, 0.0117, 0.0117, 0.0117, 0.0117, 0.0118, 0.0117, 0.0117, 0.0117, 0.0117, 0.0117, 0.0117, 0.0117, 0.0117, 0.0117, 0.0117, 0.0117, 0.0117, 0.0117, 0.0117, 0.0117, 0.0117, 0.0117, 0.0117, 0.0117, 0.0117, 0.0117, 0.0117, 0.0117, 0.0117, 0.0117, 0.0117, 0.0117, 0.0117, 0.0117, 0.0117, 0.0117, 0.0117, 0.0117, 0.0117, 0.0117, 0.0117, 0.0117, 0.0117, 0.0117, 0.0117, 0.0117, 0.0117, 0.0117, 0.0117, 0.0117, 0.0117, 0.0117, 0.0117, 0.0117, 0.0117, 0.0117, 0.0117, 0.0117, 0.0117, 0.0117, 0.0117, 0.0117, 0.0117, 0.0117, 0.0117, 0.0117, 0.0117, 0.0117, 0.0117, 0.0117, 0.0117, 0.0117, 0.0117, 0.0117, 0.0117, 0.0117, 0.0117, 0.0117, 0.0117, 0.0117, 0.0117, 0.0117, 0.0117, 0.0117, 0.0117, 0.0117, 0.0117, 0.0117, 0.0117, 0.0117, 0.0117, 0.0117, 0.0117, 0.0117, 0.0117, 0.0117, 0.0117, 0.0117, 0.0117, 0.0117, 0.0117, 0.0117, 0.0117, 0.0117, 0.0117, 0.0117, 0.0117, 0.0117, 0.0117, 0.0117, 0.0117, 0.0117, 0.0117, 0.0117, 0.0117, 0.0117, 0.0117, 0.0117, 0.0117, 0.0117, 0.0117, 0.0117, 0.0117, 0.0117, 0.0117, 0.0117, 0.0117, 0.0117, 0.0117, 0.0117, 0.0117, 0.0117, 0.0117, 0.0117, 0.0117, 0.0117, 0.0117, 0.0117, 0.0117, 0.0117, 0.0117, 0.0117, 0.0117, 0.0117, 0.0117, 0.0117, 0.0117, 0.0117, 0.0117, 0.0117, 0.0117, 0.0117, 0.0117, 0.0117, 0.0117, 0.0117, 0.0117, 0.0117, 0.0117, 0.0117, 0.0117, 0.0117, 0.0117, 0.0117, 0.0117, 0.0117, 0.0117, 0.0117, 0.0117, 0.0117, 0.0117, 0.0117, 0.0117, 0.0117, 0.0117, 0.0117, 0.0117, 0.0117, 0.0117, 0.0117, 0.0117, 0.0117, 0.0117, 0.0117, 0.0117, 0.0117, 0.0117, 0.0117, 0.0117, 0.0117, 0.0117, 0.0117, 0.0117, 0.0117, 0.0117, 0.0117, 0.0117, 0.0117, 0.0117, 0.0117, 0.0117, 0.0117, 0.0117, 0.0117, 0.0117, 0.0117, 0.0117, 0.0117, 0.0117, 0.0117, 0.0117, 0.0117, 0.0117, 0.0117, 0.0117, 0.0117, 0.0117, 0.0117, 0.0117, 0.0117, 0.0117, 0.0117, 0.0117, 0.0117, 0.0117, 0.0117, 0.0117, 0.0117, 0.0117, 0.0117, 0.017, 0.017, 0.017, 0.017, 0.017, 0.017, 0.017, 0.017, 0.017, 0.017, 0.017, 0.017, 0.017, 0
0.0118, 0.0118, 0.0118, 0.0118, 0.0118, 0.0118, 0.0119, 0.0119, 0.0119, 0.0119, 0.0119, 0.0119, 0.0119, 0.0119, 0.0119, 0.0119, 0.0119, 0.0119, 0.0119, 0.0119, 0.0119, 0.0119, 0.0119, 0.0119, 0.0119, 0.0119, 0.0119, 0.0119, 0.0119, 0.0119, 0.0119, 0.0119, 0.0119, 0.0119, 0.0119, 0.0119, 0.0119, 0.0119, 0.0119, 0.0119, 0.0119, 0.0119, 0.0119, 0.0119, 0.0119, 0.0119, 0.0119, 0.0119, 0.0119, 0.0119, 0.0119, 0.0119, 0.0119, 0.0119, 0.0119, 0.0119, 0.0119, 0.0119, 0.0119, 0.0119, 0.0119, 0.0119, 0.0119, 0.0119, 0.0119, 0.0119, 0.0119, 0.0119, 0.0119, 0.0119, 0.0119, 0.0119, 0.0119, 0.0119, 0.0119, 0.0119, 0.0119, 0.0119, 0.0119, 0.0119, 0.0119, 0.0119, 0.0119, 0.0119, 0.0119, 0.0119, 0.0119, 0.0119, 0.0119, 0.0119, 0.0119, 0.0119, 0.0119, 0.0119, 0.0119, 0.0119, 0.0119, 0.0119, 0.0119, 0.0119, 0.0119, 0.0119, 0.0119, 0.0119, 0.0119, 0.0119, 0.0119, 0.0119, 0.0119, 0.0119, 0.0119, 0.0119, 0.0119, 0.0119, 0.0119, 0.0119, 0.0119, 0.0119, 0.0119, 0.0119, 0.0119, 0.0119, 0.0119, 0.0119, 0.0119, 0.0119, 0.0119, 0.0119, 0.0119, 0.0119, 0.0119, 0.0119, 0.0119, 0.0119, 0.0119, 0.0119, 0.0119, 0.0119, 0.0119, 0.0119, 0.0119, 0.0119, 0.0119, 0.0119, 0.0119, 0.0119, 0.0119, 0.0119, 0.0119, 0.0119, 0.0119, 0.0119, 0.0119, 0.0119, 0.0119, 0.0119, 0.0119, 0.0119, 0.0119, 0.0119, 0.0119, 0.0119, 0.0119, 0.0119, 0.0119, 0.0119, 0.0119, 0.0119, 0.0119, 0.0119, 0.0119, 0.0119, 0.0119, 0.0119, 0.0119, 0.0119, 0.0119, 0.0119, 0.0119, 0.0119, 0.0119, 0.0119, 0.0119, 0.0119, 0.0119, 0.0119, 0.0119, 0.0119, 0.0119, 0.0119, 0.0119, 0.0119, 0.0119, 0.0119, 0.0119, 0.0119, 0.0119, 0.0119, 0.0119, 0.0119, 0.0119, 0.0119, 0.0119, 0.0119, 0.0119, 0.0119, 0.0119, 0.0119, 0.0119, 0.0119, 0.0119, 0.0119, 0.0119, 0.0119, 0.0119, 0.0119, 0.0119, 0.0119, 0.0119, 0.0119, 0.0119, 0.0119, 0.0119, 0.0119, 0.0119, 0.0119, 0.0119, 0.0119, 0.0119, 0.0119, 0.0119, 0.0119, 0.0119, 0.0119, 0.0119, 0.0119, 0.0119, 0.0119, 0.0119, 0.0119, 0.0119, 0.0119, 0.0119, 0.0119, 0.0119, 0.0119, 0.0119, 0.0119, 0.0119, 0.0119, 0.0119, 0.0119, 0.0119, 0.0119, 0.0119, 0.01
0.0119, 0.0120, 0.0120, 0.0120, 0.0120, 0.0120, 0.0121, 0.0121, 0.0121, 0.0121, 0.0121, 0.0121, 0.0121, 0.0121, 0.0121, 0.0121, 0.0121, 0.0121, 0.0121, 0.0121, 0.0121, 0.0121, 0.0121, 0.0121, 0.0121, 0.0121, 0.0121, 0.0121, 0.0121, 0.0121, 0.0121, 0.0121, 0.0121, 0.0121, 0.0121, 0.0121, 0.0121, 0.0121, 0.0121, 0.0121, 0.0121, 0.0121, 0.0121, 0.0121, 0.0121, 0.0121, 0.0121, 0.0121, 0.0121, 0.0121, 0.0121, 0.0121, 0.0121, 0.0121, 0.0121, 0.0121, 0.0121, 0.0121, 0.0121, 0.0121, 0.0121, 0.0121, 0.0121, 0.0121, 0.0121, 0.0121, 0.0121, 0.0121, 0.0121, 0.0121, 0.0121, 0.0121, 0.0121, 0.0121, 0.0121, 0.0121, 0.0121, 0.0121, 0.0121, 0.0121, 0.0121, 0.0121, 0.0121, 0.0121, 0.0121, 0.0121, 0.0121, 0.0121, 0.0121, 0.0121, 0.0121, 0.0121, 0.0121, 0.0121, 0.0121, 0.0121, 0.0121, 0.0121, 0.0121, 0.0121, 0.0121, 0.0121, 0.0121, 0.0121, 0.0121, 0.0121, 0.0121, 0.0121, 0.0121, 0.0121, 0.0121, 0.0121, 0.0121, 0.0121, 0.0121, 0.0121, 0.0121, 0.0121, 0.0121, 0.0121, 0.0121, 0.0121, 0.0121, 0.0121, 0.0121, 0.0121, 0.0121, 0.0121, 0.0121, 0.0121, 0.0121, 0.0121, 0.0121, 0.0121, 0.0121, 0.0121, 0.0121, 0.0121, 0.0121, 0.0121, 0.0121, 0.0121, 0.0121, 0.0121, 0.0121, 0.0121, 0.0121, 0.0121, 0.0121, 0.0121, 0.0121, 0.0121, 0.0121, 0.0121, 0.0121, 0.0121, 0.0121, 0.0121, 0.0121, 0.0121, 0.0121, 0.0121, 0.0121, 0.0121, 0.0121, 0.0121, 0.0121, 0.0121, 0.0121, 0.0121, 0.0121, 0.0121, 0.0121, 0.0121, 0.0121, 0.0121, 0.0121, 0.0121, 0.0121, 0.0121, 0.0121, 0.0121, 0.0121, 0.0121, 0.0121, 0.0121, 0.0121, 0.0121, 0.0121, 0.0121, 0.0121, 0.0121, 0.0121, 0.0121, 0.0121, 0.0121, 0.0121, 0.0121, 0.0121, 0.0121, 0.0121, 0.0121, 0.0121, 0.0121, 0.0121, 0.0121, 0.0121, 0.0121, 0.0121, 0.0121, 0.0121, 0.0121, 0.0121, 0.0121, 0.0121, 0.0121, 0.0121, 0.0121, 0.0121, 0.0121, 0.0121, 0.0121, 0.0121, 0.0121, 0.0121, 0.0121, 0.0121, 0.0121, 0.0121, 0.0121, 0.0121, 0.0121, 0.0121, 0.0121, 0.0121, 0.0121, 0.0121, 0.0121, 0.0121, 0.0121, 0.0121, 0.0121, 0.0121, 0.0121, 0.0121, 0.0121, 0.0121, 0.0121, 0.0121, 0.0121, 0.0121, 0.0121, 0.0121, 0.0121, 0.0121, 0.01
0.0122, 0.0122, 0.0122, 0.0122, 0.0122, 0.0122, 0.0123, 0.0123, 0.0123, 0.0123, 0.0124, 0.0124, 0.0124, 0.0124, 0.0124, 0.0124, 0.0124, 0.0124, 0.0124, 0.0124, 0.0124, 0.0124, 0.0124, 0.0124, 0.0124, 0.0124, 0.0124, 0.0124, 0.0124, 0.0124, 0.0124, 0.0124, 0.0124, 0.0124, 0.0124, 0.0124, 0.0124, 0.0124, 0.0124, 0.0124, 0.0124, 0.0124, 0.0124, 0.0124, 0.0124, 0.0124, 0.0124, 0.0124, 0.0124, 0.0124, 0.0124, 0.0124, 0.0124, 0.0124, 0.0124, 0.0124, 0.0124, 0.0124, 0.0124, 0.0124, 0.0124, 0.0124, 0.0124, 0.0124, 0.0124, 0.0124, 0.0124, 0.0124, 0.0124, 0.0124, 0.0124, 0.0124, 0.0124, 0.0124, 0.0124, 0.0124, 0.0124, 0.0124, 0.0124, 0.0124, 0.0124, 0.0124, 0.0124, 0.0124, 0.0124, 0.0124, 0.0124, 0.0124, 0.0124, 0.0124, 0.0124, 0.0124, 0.0124, 0.0124, 0.0124, 0.0124, 0.0124, 0.0124, 0.0124, 0.0124, 0.0124, 0.0124, 0.0124, 0.0124, 0.0124, 0.0124, 0.0124, 0.0124, 0.0124, 0.0124, 0.0124, 0.0124, 0.0124, 0.0124, 0.0124, 0.0124, 0.0124, 0.0124, 0.0124, 0.0124, 0.0124, 0.0124, 0.0124, 0.0124, 0.0124, 0.0124, 0.0124, 0.0124, 0.0124, 0.0124, 0.0124, 0.0124, 0.0124, 0.0124, 0.0124, 0.0124, 0.0124, 0.0124, 0.0124, 0.0124, 0.0124, 0.0124, 0.0124, 0.0124, 0.0124, 0.0124, 0.0124, 0.0124, 0.0124, 0.0124, 0.0124, 0.0124, 0.0124, 0.0124, 0.0124, 0.0124, 0.0124, 0.0124, 0.0124, 0.0124, 0.0124, 0.0124, 0.0124, 0.0124, 0.0124, 0.0124, 0.0124, 0.0124, 0.0124, 0.0124, 0.0124, 0.0124, 0.0124, 0.0124, 0.0124, 0.0124, 0.0124, 0.0124, 0.0124, 0.0124, 0.0124, 0.0124, 0.0124, 0.0124, 0.0124, 0.0124, 0.0124, 0.0124, 0.0124, 0.0124, 0.0124, 0.0124, 0.0124, 0.0124, 0.0124, 0.0124, 0.0124, 0.0124, 0.0124, 0.0124, 0.0124, 0.0124, 0.0124, 0.0124, 0.0124, 0.0124, 0.0124, 0.0124, 0.0124, 0.0124, 0.0124, 0.0124, 0.0124, 0.0124, 0.0124, 0.0124, 0.0124, 0.0124, 0.0124, 0.0124, 0.0124, 0.0124, 0.0124, 0.0124, 0.0124, 0.0124, 0.0124, 0.0124, 0.0124, 0.0124, 0.0124, 0.0124, 0.0124, 0.0124, 0.0124, 0.0124, 0.0124, 0.0124, 0.0124, 0.0124, 0.0124, 0.0124, 0.0124, 0.0124, 0.0124, 0.0124, 0.0124, 0.0124, 0.0124, 0.0124, 0.0124, 0.0124, 0.0124, 0.0124, 0.0124, 0.01
0.0124, 0.0124, 0.0125, 0.0125, 0.0125, 0.0125, 0.0126, 0.0126, 0.0126, 0.0126, 0.0126, 0.0127, 0.0126, 0.0126, 0.0126, 0.0126, 0.0126, 0.0126, 0.0126, 0.0126, 0.0126, 0.0126, 0.0126, 0.0126, 0.0126, 0.0126, 0.0126, 0.0126, 0.0126, 0.0126, 0.0126, 0.0126, 0.0126, 0.0126, 0.0126, 0.0126, 0.0126, 0.0126, 0.0126, 0.0126, 0.0126, 0.0126, 0.0126, 0.0126, 0.0126, 0.0126, 0.0126, 0.0126, 0.0126, 0.0126, 0.0126, 0.0126, 0.0126, 0.0126, 0.0126, 0.0126, 0.0126, 0.0126, 0.0126, 0.0126, 0.0126, 0.0126, 0.0126, 0.0126, 0.0126, 0.0126, 0.0126, 0.0126, 0.0126, 0.0126, 0.0126, 0.0126, 0.0126, 0.0126, 0.0126, 0.0126, 0.0126, 0.0126, 0.0126, 0.0126, 0.0126, 0.0126, 0.0126, 0.0126, 0.0126, 0.0126, 0.0126, 0.0126, 0.0126, 0.0126, 0.0126, 0.0126, 0.0126, 0.0126, 0.0126, 0.0126, 0.0126, 0.0126, 0.0126, 0.0126, 0.0126, 0.0126, 0.0126, 0.0126, 0.0126, 0.0126, 0.0126, 0.0126, 0.0126, 0.0126, 0.0126, 0.0126, 0.0126, 0.0126, 0.0126, 0.0126, 0.0126, 0.0126, 0.0126, 0.0126, 0.0126, 0.0126, 0.0126, 0.0126, 0.0126, 0.0126, 0.0126, 0.0126, 0.0126, 0.0126, 0.0126, 0.0126, 0.0126, 0.0126, 0.0126, 0.0126, 0.0126, 0.0126, 0.0126, 0.0126, 0.0126, 0.0126, 0.0126, 0.0126, 0.0126, 0.0126, 0.0126, 0.0126, 0.0126, 0.0126, 0.0126, 0.0126, 0.0126, 0.0126, 0.0126, 0.0126, 0.0126, 0.0126, 0.0126, 0.0126, 0.0126, 0.0126, 0.0126, 0.0126, 0.0126, 0.0126, 0.0126, 0.0126, 0.0126, 0.0126, 0.0126, 0.0126, 0.0126, 0.0126, 0.0126, 0.0126, 0.0126, 0.0126, 0.0126, 0.0126, 0.0126, 0.0126, 0.0126, 0.0126, 0.0126, 0.0126, 0.0126, 0.0126, 0.0126, 0.0126, 0.0126, 0.0126, 0.0126, 0.0126, 0.0126, 0.0126, 0.0126, 0.0126, 0.0126, 0.0126, 0.0126, 0.0126, 0.0126, 0.0126, 0.0126, 0.0126, 0.0126, 0.0126, 0.0126, 0.0126, 0.0126, 0.0126, 0.0126, 0.0126, 0.0126, 0.0126, 0.0126, 0.0126, 0.0126, 0.0126, 0.0126, 0.0126, 0.0126, 0.0126, 0.0126, 0.0126, 0.0126, 0.0126, 0.0126, 0.0126, 0.0126, 0.0126, 0.0126, 0.0126, 0.0126, 0.0126, 0.0126, 0.0126, 0.0126, 0.0126, 0.0126, 0.0126, 0.0126, 0.0126, 0.0126, 0.0126, 0.0126, 0.0126, 0.0126, 0.0126, 0.0126, 0.0126, 0.0126, 0.0126, 0.0126, 0.01
0.0127, 0.0127, 0.0128, 0.0128, 0.0128, 0.0128, 0.0129, 0.0129, 0.0129, 0.0130, 0.0130, 0.0130, 0.0130, 0.0130, 0.0130, 0.0130, 0.0130, 0.0130, 0.0130, 0.0130, 0.0130, 0.0130, 0.0130, 0.0130, 0.0130, 0.0130, 0.0130, 0.0130, 0.0130, 0.0130, 0.0130, 0.0130, 0.0130, 0.0130, 0.0130, 0.0130, 0.0130, 0.0130, 0.0130, 0.0130, 0.0130, 0.0130, 0.0130, 0.0130, 0.0130, 0.0130, 0.0130, 0.0130, 0.0130, 0.0130, 0.0130, 0.0130, 0.0130, 0.0130, 0.0130, 0.0130, 0.0130, 0.0130, 0.0130, 0.0130, 0.0130, 0.0130, 0.0130, 0.0130, 0.0130, 0.0130, 0.0130, 0.0130, 0.0130, 0.0130, 0.0130, 0.0130, 0.0130, 0.0130, 0.0130, 0.0130, 0.0130, 0.0130, 0.0130, 0.0130, 0.0130, 0.0130, 0.0130, 0.0130, 0.0130, 0.0130, 0.0130, 0.0130, 0.0130, 0.0130, 0.0130, 0.0130, 0.0130, 0.0130, 0.0130, 0.0130, 0.0130, 0.0130, 0.0130, 0.0130, 0.0130, 0.0130, 0.0130, 0.0130, 0.0130, 0.0130, 0.0130, 0.0130, 0.0130, 0.0130, 0.0130, 0.0130, 0.0130, 0.0130, 0.0130, 0.0130, 0.0130, 0.0130, 0.0130, 0.0130, 0.0130, 0.0130, 0.0130, 0.0130, 0.0130, 0.0130, 0.0130, 0.0130, 0.0130, 0.0130, 0.0130, 0.0130, 0.0130, 0.0130, 0.0130, 0.0130, 0.0130, 0.0130, 0.0130, 0.0130, 0.0130, 0.0130, 0.0130, 0.0130, 0.0130, 0.0130, 0.0130, 0.0130, 0.0130, 0.0130, 0.0130, 0.0130, 0.0130, 0.0130, 0.0130, 0.0130, 0.0130, 0.0130, 0.0130, 0.0130, 0.0130, 0.0130, 0.0130, 0.0130, 0.0130, 0.0130, 0.0130, 0.0130, 0.0130, 0.0130, 0.0130, 0.0130, 0.0130, 0.0130, 0.0130, 0.0130, 0.0130, 0.0130, 0.0130, 0.0130, 0.0130, 0.0130, 0.0130, 0.0130, 0.0130, 0.0130, 0.0130, 0.0130, 0.0130, 0.0130, 0.0130, 0.0130, 0.0130, 0.0130, 0.0130, 0.0130, 0.0130, 0.0130, 0.0130, 0.0130, 0.0130, 0.0130, 0.0130, 0.0130, 0.0130, 0.0130, 0.0130, 0.0130, 0.0130, 0.0130, 0.0130, 0.0130, 0.0130, 0.0130, 0.0130, 0.0130, 0.0130, 0.0130, 0.0130, 0.0130, 0.0130, 0.0130, 0.0130, 0.0130, 0.0130, 0.0130, 0.0130, 0.0130, 0.0130, 0.0130, 0.0130, 0.0130, 0.0130, 0.0130, 0.0130, 0.0130, 0.0130, 0.0130, 0.0130, 0.0130, 0.0130, 0.0130, 0.0130, 0.0130, 0.0130, 0.0130, 0.0130, 0.0130, 0.0130, 0.0130, 0.0130, 0.0130, 0.0130, 0.0130, 0.0130, 0.01
0.0130, 0.0131, 0.0131, 0.0131, 0.0132, 0.0132, 0.0132, 0.0133, 0.0133, 0.0133, 0.0134, 0.0134, 0.0134, 0.0134, 0.0134, 0.0134, 0.0134, 0.0134, 0.0134, 0.0134, 0.0134, 0.0134, 0.0134, 0.0134, 0.0134, 0.0134, 0.0134, 0.0134, 0.0134, 0.0134, 0.0134, 0.0134, 0.0134, 0.0134, 0.0134, 0.0134, 0.0134, 0.0134, 0.0134, 0.0134, 0.0134, 0.0134, 0.0134, 0.0134, 0.0134, 0.0134, 0.0134, 0.0134, 0.0134, 0.0134, 0.0134, 0.0134, 0.0134, 0.0134, 0.0134, 0.0134, 0.0134, 0.0134, 0.0134, 0.0134, 0.0134, 0.0134, 0.0134, 0.0134, 0.0134, 0.0134, 0.0134, 0.0134, 0.0134, 0.0134, 0.0134, 0.0134, 0.0134, 0.0134, 0.0134, 0.0134, 0.0134, 0.0134, 0.0134, 0.0134, 0.0134, 0.0134, 0.0134, 0.0134, 0.0134, 0.0134, 0.0134, 0.0134, 0.0134, 0.0134, 0.0134, 0.0134, 0.0134, 0.0134, 0.0134, 0.0134, 0.0134, 0.0134, 0.0134, 0.0134, 0.0134, 0.0134, 0.0134, 0.0134, 0.0134, 0.0134, 0.0134, 0.0134, 0.0134, 0.0134, 0.0134, 0.0134, 0.0134, 0.0134, 0.0134, 0.0134, 0.0134, 0.0134, 0.0134, 0.0134, 0.0134, 0.0134, 0.0134, 0.0134, 0.0134, 0.0134, 0.0134, 0.0134, 0.0134, 0.0134, 0.0134, 0.0134, 0.0134, 0.0134, 0.0134, 0.0134, 0.0134, 0.0134, 0.0134, 0.0134, 0.0134, 0.0134, 0.0134, 0.0134, 0.0134, 0.0134, 0.0134, 0.0134, 0.0134, 0.0134, 0.0134, 0.0134, 0.0134, 0.0134, 0.0134, 0.0134, 0.0134, 0.0134, 0.0134, 0.0134, 0.0134, 0.0134, 0.0134, 0.0134, 0.0134, 0.0134, 0.0134, 0.0134, 0.0134, 0.0134, 0.0134, 0.0134, 0.0134, 0.0134, 0.0134, 0.0134, 0.0134, 0.0134, 0.0134, 0.0134, 0.0134, 0.0134, 0.0134, 0.0134, 0.0134, 0.0134, 0.0134, 0.0134, 0.0134, 0.0134, 0.0134, 0.0134, 0.0134, 0.0134, 0.0134, 0.0134, 0.0134, 0.0134, 0.0134, 0.0134, 0.0134, 0.0134, 0.0134, 0.0134, 0.0134, 0.0134, 0.0134, 0.0134, 0.0134, 0.0134, 0.0134, 0.0134, 0.0134, 0.0134, 0.0134, 0.0134, 0.0134, 0.0134, 0.0134, 0.0134, 0.0134, 0.0134, 0.0134, 0.0134, 0.0134, 0.0134, 0.0134, 0.0134, 0.0134, 0.0134, 0.0134, 0.0134, 0.0134, 0.0134, 0.0134, 0.0134, 0.0134, 0.0134, 0.0134, 0.0134, 0.0134, 0.0134, 0.0134, 0.0134, 0.0144, 0.0144, 0.0144, 0.0144, 0.0144, 0.0144, 0.0144, 0.0144, 0.0144, 0.0144, 0.0144, 0.01
0.0134, 0.0134, 0.0135, 0.0135, 0.0135, 0.0136, 0.0136, 0.0137, 0.0137, 0.0137, 0.0138, 0.0134, 0.0136, 0.0136, 0.0137, 0.0137, 0.0137, 0.0138, 0.0138, 0.0138, 0.0138, 0.0138, 0.0138, 0.0138, 0.0138, 0.0138, 0.0138, 0.0138, 0.0138, 0.0138, 0.0138, 0.0138, 0.0138, 0.0138, 0.0138, 0.0138, 0.0138, 0.0138, 0.0138, 0.0138, 0.0138, 0.0138, 0.0138, 0.0138, 0.0138, 0.0138, 0.0138, 0.0138, 0.0138, 0.0138, 0.0138, 0.0138, 0.0138, 0.0138, 0.0138, 0.0138, 0.0138, 0.0138, 0.0138, 0.0138, 0.0138, 0.0138, 0.0138, 0.0138, 0.0138, 0.0138, 0.0138, 0.0138, 0.0138, 0.0138, 0.0138, 0.0138, 0.0138, 0.0138, 0.0138, 0.0138, 0.0138, 0.0138, 0.0138, 0.0138, 0.0138, 0.0138, 0.0138, 0.0138, 0.0138, 0.0138, 0.0138, 0.0138, 0.0138, 0.0138, 0.0138, 0.0138, 0.0138, 0.0138, 0.0138, 0.0138, 0.0138, 0.0138, 0.0138, 0.0138, 0.0138, 0.0138, 0.0138, 0.0138, 0.0138, 0.0138, 0.0138, 0.0138, 0.0138, 0.0138, 0.0138, 0.0138, 0.0138, 0.0138, 0.0138, 0.0138, 0.0138, 0.0138, 0.0138, 0.0138, 0.0138, 0.0138, 0.0138, 0.0138, 0.0138, 0.0138, 0.0138, 0.0138, 0.0138, 0.0138, 0.0138, 0.0138, 0.0138, 0.0138, 0.0138, 0.0138, 0.0138, 0.0138, 0.0138, 0.0138, 0.0138, 0.0138, 0.0138, 0.0138, 0.0138, 0.0138, 0.0138, 0.0138, 0.0138, 0.0138, 0.0138, 0.0138, 0.0138, 0.0138, 0.0138, 0.0138, 0.0138, 0.0138, 0.0138, 0.0138, 0.0138, 0.0138, 0.0138, 0.0138, 0.0138, 0.0138, 0.0138, 0.0138, 0.0138, 0.0138, 0.0138, 0.0138, 0.0138, 0.0138, 0.0138, 0.0138, 0.0138, 0.0138, 0.0138, 0.0138, 0.0138, 0.0138, 0.0138, 0.0138, 0.0138, 0.0138, 0.0138, 0.0138, 0.0138, 0.0138, 0.0138, 0.0138, 0.0138, 0.0138, 0.0138, 0.0138, 0.0138, 0.0138, 0.0138, 0.0138, 0.0138, 0.0138, 0.0138, 0.0138, 0.0138, 0.0138, 0.0138, 0.0138, 0.0138, 0.0138, 0.0138, 0.0138, 0.0138, 0.0138, 0.0138, 0.0138, 0.0138, 0.0138, 0.0138, 0.0138, 0.0138, 0.0138, 0.0138, 0.0138, 0.0138, 0.0138, 0.0138, 0.0138, 0.0138, 0.0138, 0.0138, 0.0138, 0.0138, 0.0138, 0.0138, 0.0138, 0.0138, 0.0138, 0.0138, 0.0138, 0.0138, 0.0138, 0.0138, 0.0138, 0.0138, 0.0138, 0.0138, 0.0138, 0.0138, 0.0138, 0.0138, 0.0138, 0.0138, 0.0138, 0.0138, 0.01
  0.0138, 0.0139, 0.0139, 0.0139, 0.0140, 0.0140, 0.0141, 0.0141, 0.0141, 0.0142, 0.0142,
0.0143, 0.0143, 0.0144, 0.0144, 0.0144, 0.0145, 0.0145, 0.0146, 0.0146, 0.0147, 0.0147, 0.0147, 0.0147, 0.0147, 0.0147, 0.0147, 0.0147, 0.0147, 0.0147, 0.0147, 0.0147, 0.0147, 0.0147, 0.0147, 0.0147, 0.0147, 0.0147, 0.0147, 0.0147, 0.0147, 0.0147, 0.0147, 0.0147, 0.0147, 0.0147, 0.0147, 0.0147, 0.0147, 0.0147, 0.0147, 0.0147, 0.0147, 0.0147, 0.0147, 0.0147, 0.0147, 0.0147, 0.0147, 0.0147, 0.0147, 0.0147, 0.0147, 0.0147, 0.0147, 0.0147, 0.0147, 0.0147, 0.0147, 0.0147, 0.0147, 0.0147, 0.0147, 0.0147, 0.0147, 0.0147, 0.0147, 0.0147, 0.0147, 0.0147, 0.0147, 0.0147, 0.0147, 0.0147, 0.0147, 0.0147, 0.0147, 0.0147, 0.0147, 0.0147, 0.0147, 0.0147, 0.0147, 0.0147, 0.0147, 0.0147, 0.0147, 0.0147, 0.0147, 0.0147, 0.0147, 0.0147, 0.0147, 0.0147, 0.0147, 0.0147, 0.0147, 0.0147, 0.0147, 0.0147, 0.0147, 0.0147, 0.0147, 0.0147, 0.0147, 0.0147, 0.0147, 0.0147, 0.0147, 0.0147, 0.0147, 0.0147, 0.0147, 0.0147, 0.0147, 0.0147, 0.0147, 0.0147, 0.0147, 0.0147, 0.0147, 0.0147, 0.0147, 0.0147, 0.0147, 0.0147, 0.0147, 0.0147, 0.0147, 0.0147, 0.0147, 0.0147, 0.0147, 0.0147, 0.0147, 0.0147, 0.0147, 0.0147, 0.0147, 0.0147, 0.0147, 0.0147, 0.0147, 0.0147, 0.0147, 0.0147, 0.0147, 0.0147, 0.0147, 0.0147, 0.0147, 0.0147, 0.0147, 0.0147, 0.0147, 0.0147, 0.0147, 0.0147, 0.0147, 0.0147, 0.0147, 0.0147, 0.0147, 0.0147, 0.0147, 0.0147, 0.0147, 0.0147, 0.0147, 0.0147, 0.0147, 0.0147, 0.0147, 0.0147, 0.0147, 0.0147, 0.0147, 0.0147, 0.0147, 0.0147, 0.0147, 0.0147, 0.0147, 0.0147, 0.0147, 0.0147, 0.0147, 0.0147, 0.0147, 0.0147, 0.0147, 0.0147, 0.0147, 0.0147, 0.0147, 0.0147, 0.0147, 0.0147, 0.0147, 0.0147, 0.0147, 0.0147, 0.0147, 0.0147, 0.0147, 0.0147, 0.0147, 0.0147, 0.0147, 0.0147, 0.0147, 0.0147, 0.0147, 0.0147, 0.0147, 0.0147, 0.0147, 0.0147, 0.0147, 0.0147, 0.0147, 0.0147, 0.0147, 0.0147, 0.0147, 0.0147, 0.0147, 0.0147, 0.0147, 0.0147, 0.0147, 0.0147, 0.0147, 0.0147, 0.0147, 0.0147, 0.0147, 0.0147, 0.0147, 0.0147, 0.0147, 0.0147, 0.0147, 0.0147, 0.0147, 0.0147, 0.0147, 0.0147, 0.0147, 0.0147, 0.0147, 0.0147, 0.0147, 0.0147, 0.0147, 0.0147, 0.01
0.0148, 0.0148, 0.0148, 0.0149, 0.0149, 0.0150, 0.0150, 0.0151, 0.0151, 0.0152, 0.0152,
0.0153, 0.0153, 0.0154, 0.0154, 0.0155, 0.0155, 0.0156, 0.0156, 0.0157, 0.0157, 0.0158, 0.0157, 0.0158, 0.0158, 0.0158, 0.0158, 0.0158, 0.0158, 0.0158, 0.0158, 0.0158, 0.0158, 0.0158, 0.0158, 0.0158, 0.0158, 0.0158, 0.0158, 0.0158, 0.0158, 0.0158, 0.0158, 0.0158, 0.0158, 0.0158, 0.0158, 0.0158, 0.0158, 0.0158, 0.0158, 0.0158, 0.0158, 0.0158, 0.0158, 0.0158, 0.0158, 0.0158, 0.0158, 0.0158, 0.0158, 0.0158, 0.0158, 0.0158, 0.0158, 0.0158, 0.0158, 0.0158, 0.0158, 0.0158, 0.0158, 0.0158, 0.0158, 0.0158, 0.0158, 0.0158, 0.0158, 0.0158, 0.0158, 0.0158, 0.0158, 0.0158, 0.0158, 0.0158, 0.0158, 0.0158, 0.0158, 0.0158, 0.0158, 0.0158, 0.0158, 0.0158, 0.0158, 0.0158, 0.0158, 0.0158, 0.0158, 0.0158, 0.0158, 0.0158, 0.0158, 0.0158, 0.0158, 0.0158, 0.0158, 0.0158, 0.0158, 0.0158, 0.0158, 0.0158, 0.0158, 0.0158, 0.0158, 0.0158, 0.0158, 0.0158, 0.0158, 0.0158, 0.0158, 0.0158, 0.0158, 0.0158, 0.0158, 0.0158, 0.0158, 0.0158, 0.0158, 0.0158, 0.0158, 0.0158, 0.0158, 0.0158, 0.0158, 0.0158, 0.0158, 0.0158, 0.0158, 0.0158, 0.0158, 0.0158, 0.0158, 0.0158, 0.0158, 0.0158, 0.0158, 0.0158, 0.0158, 0.0158, 0.0158, 0.0158, 0.0158, 0.0158, 0.0158, 0.0158, 0.0158, 0.0158, 0.0158, 0.0158, 0.0158, 0.0158, 0.0158, 0.0158, 0.0158, 0.0158, 0.0158, 0.0158, 0.0158, 0.0158, 0.0158, 0.0158, 0.0158, 0.0158, 0.0158, 0.0158, 0.0158, 0.0158, 0.0158, 0.0158, 0.0158, 0.0158, 0.0158, 0.0158, 0.0158, 0.0158, 0.0158, 0.0158, 0.0158, 0.0158, 0.0158, 0.0158, 0.0158, 0.0158, 0.0158, 0.0158, 0.0158, 0.0158, 0.0158, 0.0158, 0.0158, 0.0158, 0.0158, 0.0158, 0.0158, 0.0158, 0.0158, 0.0158, 0.0158, 0.0158, 0.0158, 0.0158, 0.0158, 0.0158, 0.0158, 0.0158, 0.0158, 0.0158, 0.0158, 0.0158, 0.0158, 0.0158, 0.0158, 0.0158, 0.0158, 0.0158, 0.0158, 0.0158, 0.0158, 0.0158, 0.0158, 0.0158, 0.0158, 0.0158, 0.0158, 0.0158, 0.0158, 0.0158, 0.0158, 0.0158, 0.0158, 0.0158, 0.0158, 0.0158, 0.0158, 0.0158, 0.0158, 0.0158, 0.0158, 0.0158, 0.0158, 0.0158, 0.0158, 0.0158, 0.0158, 0.0158, 0.0158, 0.0158, 0.0158, 0.0158, 0.0158, 0.0158, 0.0158, 0.0158, 0.0158, 0.0158, 0.0158, 0.0158, 0.01
0.0158, 0.0159, 0.0159, 0.0160, 0.0160, 0.0161, 0.0162, 0.0162, 0.0163, 0.0163, 0.0164,
0.0164, 0.0165, 0.0165, 0.0166, 0.0167, 0.0167, 0.0168, 0.0168, 0.0169, 0.0169, 0.0170, 0.0169, 0.0169, 0.0169, 0.0169, 0.0169, 0.0169, 0.0169, 0.0169, 0.0169, 0.0169, 0.0169, 0.0169, 0.0169, 0.0169, 0.0169, 0.0169, 0.0169, 0.0169, 0.0169, 0.0169, 0.0169, 0.0169, 0.0169, 0.0169, 0.0169, 0.0169, 0.0169, 0.0169, 0.0169, 0.0169, 0.0169, 0.0169, 0.0169, 0.0169, 0.0169, 0.0169, 0.0169, 0.0169, 0.0169, 0.0169, 0.0169, 0.0169, 0.0169, 0.0169, 0.0169, 0.0169, 0.0169, 0.0169, 0.0169, 0.0169, 0.0169, 0.0169, 0.0169, 0.0169, 0.0169, 0.0169, 0.0169, 0.0169, 0.0169, 0.0169, 0.0169, 0.0169, 0.0169, 0.0169, 0.0169, 0.0169, 0.0169, 0.0169, 0.0169, 0.0169, 0.0169, 0.0169, 0.0169, 0.0169, 0.0169, 0.0169, 0.0169, 0.0169, 0.0169, 0.0169, 0.0169, 0.0169, 0.0169, 0.0169, 0.0169, 0.0169, 0.0169, 0.0169, 0.0169, 0.0169, 0.0169, 0.0169, 0.0169, 0.0169, 0.0169, 0.0169, 0.0169, 0.0169, 0.0169, 0.0169, 0.0169, 0.0169, 0.0169, 0.0169, 0.0169, 0.0169, 0.0169, 0.0169, 0.0169, 0.0169, 0.0169, 0.0169, 0.0169, 0.0169, 0.0169, 0.0169, 0.0169, 0.0169, 0.0169, 0.0169, 0.0169, 0.0169, 0.0169, 0.0169, 0.0169, 0.0169, 0.0169, 0.0169, 0.0169, 0.0169, 0.0169, 0.0169, 0.0169, 0.0169, 0.0169, 0.0169, 0.0169, 0.0169, 0.0169, 0.0169, 0.0169, 0.0169, 0.0169, 0.0169, 0.0169, 0.0169, 0.0169, 0.0169, 0.0169, 0.0169, 0.0169, 0.0169, 0.0169, 0.0169, 0.0169, 0.0169, 0.0169, 0.0169, 0.0169, 0.0169, 0.0169, 0.0169, 0.0169, 0.0169, 0.0169, 0.0169, 0.0169, 0.0169, 0.0169, 0.0169, 0.0169, 0.0169, 0.0169, 0.0169, 0.0169, 0.0169, 0.0169, 0.0169, 0.0169, 0.0169, 0.0169, 0.0169, 0.0169, 0.0169, 0.0169, 0.0169, 0.0169, 0.0169, 0.0169, 0.0169, 0.0169, 0.0169, 0.0169, 0.0169, 0.0169, 0.0169, 0.0169, 0.0169, 0.0169, 0.0169, 0.0169, 0.0169, 0.0169, 0.0169, 0.0169, 0.0169, 0.0169, 0.0169, 0.0169, 0.0169, 0.0169, 0.0169, 0.0169, 0.0169, 0.0169, 0.0169, 0.0169, 0.0169, 0.0169, 0.0169, 0.0169, 0.0169, 0.0169, 0.0169, 0.0169, 0.0169, 0.0169, 0.0169, 0.0169, 0.0169, 0.0169, 0.0169, 0.0169, 0.0169, 0.0169, 0.0169, 0.0169, 0.0169, 0.0169, 0.0169, 0.0169, 0.0169, 0.0169, 0.0169, 0.01
0.0171, 0.0171, 0.0172, 0.0172, 0.0173, 0.0173, 0.0174, 0.0175, 0.0175, 0.0176, 0.0176, 0.0176, 0.0176, 0.0176, 0.0176, 0.0176, 0.0176, 0.0176, 0.0176, 0.0176, 0.0176, 0.0176, 0.0176, 0.0176, 0.0176, 0.0176, 0.0176, 0.0176, 0.0176, 0.0176, 0.0176, 0.0176, 0.0176, 0.0176, 0.0176, 0.0176, 0.0176, 0.0176, 0.0176, 0.0176, 0.0176, 0.0176, 0.0176, 0.0176, 0.0176, 0.0176, 0.0176, 0.0176, 0.0176, 0.0176, 0.0176, 0.0176, 0.0176, 0.0176, 0.0176, 0.0176, 0.0176, 0.0176, 0.0176, 0.0176, 0.0176, 0.0176, 0.0176, 0.0176, 0.0176, 0.0176, 0.0176, 0.0176, 0.0176, 0.0176, 0.0176, 0.0176, 0.0176, 0.0176, 0.0176, 0.0176, 0.0176, 0.0176, 0.0176, 0.0176, 0.0176, 0.0176, 0.0176, 0.0176, 0.0176, 0.0176, 0.0176, 0.0176, 0.0176, 0.0176, 0.0176, 0.0176, 0.0176, 0.0176, 0.0176, 0.0176, 0.0176, 0.0176, 0.0176, 0.0176, 0.0176, 0.0176, 0.0176, 0.0176, 0.0176, 0.0176, 0.0176, 0.0176, 0.0176, 0.0176, 0.0176, 0.0176, 0.0176, 0.0176, 0.0176, 0.0176, 0.0176, 0.0176, 0.0176, 0.0176, 0.0176, 0.0176, 0.0176, 0.0176, 0.0176, 0.0176, 0.0176, 0.0176, 0.0176, 0.0176, 0.0176, 0.0176, 0.0176, 0.0176, 0.0176, 0.0176, 0.0176, 0.0176, 0.0176, 0.0176, 0.0176, 0.0176, 0.0176, 0.0176, 0.0176, 0.0176, 0.0176, 0.0176, 0.0176, 0.0176, 0.0176, 0.0176, 0.0176, 0.0176, 0.0176, 0.0176, 0.0176, 0.0176, 0.0176, 0.0176, 0.0176, 0.0176, 0.0176, 0.0176, 0.0176, 0.0176, 0.0176, 0.0176, 0.0176, 0.0176, 0.0176, 0.0176, 0.0176, 0.0176, 0.0176, 0.0176, 0.0176, 0.0176, 0.0176, 0.0176, 0.0176, 0.0176, 0.0176, 0.0176, 0.0176, 0.0176, 0.0176, 0.0176, 0.0176, 0.0176, 0.0176, 0.0176, 0.0176, 0.0176, 0.0176, 0.0176, 0.0176, 0.0176, 0.0176, 0.0176, 0.0176, 0.0176, 0.0176, 0.0176, 0.0176, 0.0176, 0.0176, 0.0176, 0.0176, 0.0176, 0.0176, 0.0176, 0.0176, 0.0176, 0.0176, 0.0176, 0.0176, 0.0176, 0.0176, 0.0176, 0.0176, 0.0176, 0.0176, 0.0176, 0.0176, 0.0176, 0.0176, 0.0176, 0.0176, 0.0176, 0.0176, 0.0176, 0.0176, 0.0176, 0.0176, 0.0176, 0.0176, 0.0176, 0.0176, 0.0176, 0.0176, 0.0176, 0.0176, 0.0176, 0.0176, 0.0176, 0.0176, 0.0176, 0.0176, 0.0176, 0.0176, 0.0176, 0.0176, 0.0176, 0.0176, 0.01
0.0177,0.0178,0.0178,0.0179,0.0180,0.0180,0.0181,0.0181,0.0182,0.0183,0.0183,
0.0184, 0.0185, 0.0185, 0.0186
```

BAND BIN UNIT = MICROMETER

```
BAND BIN ORIGINAL BAND =
29, 30, 31, 32, 33, 34, 35, 36, 37, 38, 39, 40, 41, 42, 43, 44, 45, 46, 47, 48, 49, 50, 51, 52, 53,
 54,55,56,57,58,59,60,61,62,63,64,65,66,67,68,69,70,71,72,73,74,75,76,77,78,
 79,80,81,82,83,84,85,86,87,88,89,90,91,92,93,94,95,96,97,98,99,100,101,102,
103, 104, 105, 106, 107, 108, 109, 110, 111, 112, 113, 114, 115, 116, 117, 118, 119, 120, 121,
122,123,124,125,126,127,128,129,130,131,132,133,134,135,136,137,138,139,140,
141, 142, 143, 144, 145, 146, 147, 148, 149, 150, 151, 152, 153, 154, 155, 156, 157, 158, 159,
160,161,162,163,164,165,166,167,168,169,170,171,172,173,174,175,176,177,178,
179,180,181,182,183,184,185,186,187,188,189,190,191,192,193,194,195,196,197,
198,199,200,201,202,203,204,205,206,207,208,209,210,211,212,213,214,215,216,
217,218,219,220,221,222,223,224,225,226,227,228,229,230,231,232,233,234,235,
236,237,238,239,240,241,242,243,244,245,246,247,248,249,250,251,252,253,254,
255,256,257,258,259,260,261,262,263,264,265,266,267,268,269,270,271,272,273,
274,275,276,277,278,279,280,281,282,283,284,285,286,287,288,289,290,291,292,
293, 294, 295, 296, 297, 298, 299, 300, 301, 302, 303, 304, 305, 306, 307, 308, 309, 310, 311,
312,313,314,315,316,317,318,319,320,321,322,323,324,325,326,327,328,329,330,
331,332,333,334,335,336,337,338,339,340,341,342,343,344,345,346,347,348,349,
350, 351, 352, 353, 354, 355, 356, 357, 358, 359, 360, 361, 362, 363, 364, 365, 366, 367, 368,
369,370,371,372,373,374,375,376,377,378,379,380,381,382,383,384,385,386,387,
388,389,390,391,392,393,394,395,396,397,398,399,400,401,402,403,404,405,406,
407,408,409,410,411,412,413,414,415,416,417,418,419,420,421,422,423,424,425,
426, 427, 428, 429, 430, 431, 432)
```

END GROUP = BAND BIN

END_OBJECT = QUBE

OBJECT = HISTORY

This is the detached label of the "quality qube" VIR_VIS_1B_1_369819195_QQ_2.QUB, associated with the qube VIR_VIS_1B_1_369819195_2.QUB:

```
PDS VERSION ID = PDS3
LABEL REVISION NOTE = "MTC 11-10-2011"
/* Dataset and Product Information */
DATA SET NAME = "DAWN VIR CAL (RDR) VESTA INFRARED SPECTRA V1.0"
DATA SET ID = "DAWN-A-VIR-3-RDR-IR-VESTA-SPECTRA-V1.0"
PRODUCT \overline{ID} = "VIR IR 1B 1 369819195 QQ"
PRODUCT TYPE = RDR
PRODUCER FULL NAME = "A. CORADINI"
PRODUCER INSTITUTION NAME = "ISTITUTO NAZIONALE DI ASTROFISICA"
PRODUCT CREATION TIME = 2014-02-04T10:28:31.476
PRODUCT VERSION ID = "02"
/* File Information */
RECORD TYPE = FIXED LENGTH
RECORD BYTES = 512
FILE RECORDS = 30
LABEL RECORDS = 29
/* Time Information */
START TIME = 2011-09-20T19:32:08.774
STOP TIME = 2011-09-20T19:42:18.516
IMAGE MID TIME = 2011-09-20T19:37:13.645
SPACECRAFT CLOCK START COUNT = "1/369819194.8588"
SPACECRAFT CLOCK STOP COUNT = "1/369819804.6010"
/* Mission description parameters */
INSTRUMENT HOST NAME = "DAWN"
INSTRUMENT HOST ID = "DAWN"
MISSION PHASE NAME = "VESTA TRANSFER TO HAMO (VTH)"
/* Instrument description parameters */
INSTRUMENT NAME = "VISIBLE AND INFRARED SPECTROMETER"
INSTRUMENT ID = "VIR"
INSTRUMENT TYPE = "IMAGING SPECTROMETER"
DESCRIPTION = "Geometrical data use the Claudia Double-Prime
coordinate system. For further information please refer to the coordinate
system document in the Document directory"
                                                             * /
/* Celestial Geometry
RIGHT ASCENSION
                                 = 294.982 <degrees>
DECLINATION
                                 = -45.862 <degrees>
                                 = 212.773 <degrees>
TWIST ANGLE
                                 = 327.227 <degrees>
CELESTIAL NORTH CLOCK ANGLE
                                 = (0.18145,
QUATERNION
                                     -0.06296,
                                     -0.92459,
                                      0.32901)
QUATERNION DESC
     Above parameters are calculated at the center time of the observation
     which is 2011-09-20T19:37:13.645. The quaternion has the form:
    w, x, y, z (i.e. SPICE format)."
                                                             * /
/* Solar geometry
                               = 341460541.0 <km>
SPACECRAFT SOLAR DISTANCE
SC SUN POSITION VECTOR
                                = (-282638804.9 < km > ,
                                      162420911.9 <km>,
```

```
101636875.2 <km>)
 SC SUN VELOCITY VECTOR
                                                                                                  = (-12.248 < km/s)
                                                                                                                  -15.261 < km/s >,
                                                                                                                     -4.342 < km/s > )
                                                                                                                                                                                         */
  /* SPICE Kernels
                                                                                                  = "DAWN VTH R02.TM"
 SPICE FILE NAME
                                                                                                   = "4 VESTA"
 TARGET NAME
 TARGET TYPE
                                                                                                     = "ASTEROID"
  /* COORDINATE SYSTEM
                                                                                                                                                                                         * /
 COORDINATE_SYSTEM_NAME
                                                                                                 = "VESTA FIXED"
  COORDINATE_SYSTEM_CENTER NAME = "4 VESTA"
  /* Geometry in "VESTA FIXED" coordinates from SPICE
                                                                                                                                                                                     * /
 SUB_SPACECRAFT_LATITUDE = -4.168 <degrees>
SUB_SPACECRAFT_LONGITUDE = 254.994 <degrees>
SUB_SPACECRAFT_AZIMUTH = 139.951 <degrees>
SPACECRAFT_ALTITUDE = 667.1 < km>
TARGET_CENTER_DISTANCE = 947.3 < km>
SC_TARGET_POSITION_VECTOR = ( 317.0 < km -650.3 < km -65
                                                                                                                                        317.0 <km>,
                                                                                                                                       -650.3 < km >,
                                                                                                                                       -612.8 < km > )
                                                                                                  = ( 0.053 < km/s >,
 SC TARGET VELOCITY VECTOR
                                                                                                                     -0.073 < km/s >,
                                                                                                                        0.101 < km/s > )
                                                                                    = 147.408 <degrees>
= -27.351 <degrees>
= 287.585 <degrees>
 LOCAL_HOUR ANGLE
 LOCAL_HOUR_ANGLE
SUB_SOLAR_LATITUDE
SUB_SOLAR_LONGITUDE
 SUB SOLAR AZIMUTH
                                                                                                  = 108.928 <degrees>
  /* Illumination
                                                                                                                                                                                        */
 INCIDENCE ANGLE
                                                                                                 = 31.075 <degrees>
 EMISSION ANGLE
                                                                                                  = 16.426 <degrees>
 PHASE ANGLE
                                                                                                   = 40.769 <degrees>
SLANT_DISTANCE = 673.1 <km>
MINIMUM_LATITUDE = -17.882 <degrees>
CENTER_LATITUDE = -11.818 <degrees>
MAXIMUM_LATITUDE = -6.141 <degrees>
WESTERNMOST_LONGITUDE = 263.691 <degrees>
CENTER_LONGITUDE = 254.711 <degrees>
EASTERNMOST_LONGITUDE = 245.728 <degrees>
HORIZONTAL_PIXEL_SCALE = 168.286 <m/pixel>
VERTICAL_PIXEL_SCALE = 168.286 <m/pixel>
NORTH_AZIMUTH = 136.862 <degrees>
  /* Image parameters
                                                                                                                                                                                        */
 ORBIT NUMBER
                                                                                                   = "N/A"
  /* Data description parameters */
 PROCESSING LEVEL ID = "3"
  DATA QUALITY ID = "1"
  DATA QUALITY DESC = "0:INCOMPLETE; 1:COMPLETE"
 TELEMETRY_SOURCE_ID = "EGSE"
 CHANNEL_ID = "IR"
 SOFTWARE VERSION ID = "VIR Calibration 2.0"
  /* Instrument status */
  INSTRUMENT MODE ID = "S H SPE H SPA F"
```

```
INSTRUMENT MODE DESC =
 "S H SPE H SPA F: Science, high spectral high spatial, Full slit
  S H SPE L SPA F: Science, high spectral low spatial, Full slit
  S H SPE L SPA F SUM: Science, high spectral low spatial, Summing
  S L SPE H SPA F: Science, Low spectral high spatial, Full slit
  S L SPE L SPA F: Science, Low spectral low spatial, Full slit
  S L SPE L SPA F SUM: Science, Low spectral low spatial, Summing
  S H SPE H SPA Q: Science, high spectral high spatial, Quarter slit
  S L SPE H SPA Q: Science, low spectral high spatial, Quarter slit
  S H SPE L SPA F MEA: Science, high spectral low spatial, Meaning
  S L SPE L SPA F MEA: Science, low spectral low spatial, Meaning
  C H SPE H SPA F: Calibration, high spectral high spatial, Full slit
  C H SPE L SPA F: Calibration, high spectral low spatial, Full slit
  SPARE: CALIBRATION Spare
  C L SPE H SPA F: Calibration, low spectral high spatial, Full slit
   L SPE L SPA F: Calibration, low spectral low spatial, Full slit
   _H_SPE_H_SPA_Q: Calibration, high spectral high spatial, Quarter slit
   _L_SPE_H_SPA_Q: Calibration, low spectral high spatial, Quarter slit"
ENCODING TYPE = "N/A"
SCAN MODE ID = "4"
DAWN: SCAN PARAMETER = (-3.7, -3.7, 4500, 60)
SCAN PARAMETER DESC = ("SCAN START ANGLE", "SCAN STOP ANGLE",
"SCAN_STEP_ANGLE", "SCAN STEP NUMBER")
DAWN:SCAN_PARAMETER_UNIT = ("DEGREES", "DEGREES", "DEGREES", "DIMENSIONLESS")
FRAME_PARAMETER = (\overline{0}.7, 1, 10, 59)
FRAME PARAMETER DESC = ("EXPOSURE_DURATION", "FRAME_SUMMING",
"EXTERNAL REPETITION TIME", "DARK ACQUISITION RATE")
DAWN: FRAME PARAMETER UNIT = ("S", "DIMENSIONLESS", "S", "DIMENSIONLESS")
DAWN: VIR IR START X POSITION=1
DAWN:VIR_IR_START_Y_POSITION=7
MAXIMUM INSTRUMENT TEMPERATURE = (80.5, 138.6, 138.6, 74.6)
INSTRUMENT TEMPERATURE POINT = ("FOCAL PLANE", "TELESCOPE", "SPECTROMETER",
"CRYOCOOLER")
DAWN: INSTRUMENT TEMPERATURE UNIT = ("K", "K", "K", "K")
PHOTOMETRIC CORRECTION TYPE = "NONE"
/* Pointers to first record of objects in file */
^{\text{HISTORY}} = 30
OBJECT = HISTORY
END OBJECT = HISTORY
^QUBE = "VIR IR 1B 1 369819195 QQ 2.QUB"
/* Quality Cube */
OBJECT = QUBE
AXES
                             = 3
AXIS NAME
                             = (BAND, SAMPLE, LINE)
 CORE ITEMS
                            = (432, 256, 3)
                            = 4
 CORE ITEM BYTES
 CORE ITEM TYPE
                            = "IEEE REAL"
 CORE BASE
                            = 0.0
                            = 1.0
 CORE MULTIPLIER
 CORE VALID MINIMUM
                            = 0
 CORE NULL
                            = -32768
 CORE LOW REPR SATURATION = -32767
 CORE LOW INSTR SATURATION = -32767
 CORE HIGH REPR SATURATION = -32767
 CORE HIGH INSTR SATURATION = -32767
 CORE NAME
                             = ("WAVELENGTH", "FWHM", "FLAG")
 CORE_UNIT
                             = ("MICRON", "MICRON", "DIMENSIONLESS")
 SUFFIX BYTES
                             = 4
 SUFFIX ITEMS
                             = (0, 0, 0)
END OBJECT = QUBE
```

```
END
```

OBJECT = HISTORY

```
END OBJECT = HISTORY
```

The format of the detached PDS label for the housekeeping data associated with the RDR data is identical to of the EDR HK files. Please see the sample EDR HK label above for details.

Index Table Label

At following is an example detached for an INDEX table (INDEX.TAB).

```
PDS VERSION ID
                             = PDS3
RECORD TYPE
                             = FIXED LENGTH
RECORD BYTES
                             = 263
FILE RECORDS
                            = 4150
^HEADER
                             = ("INDEX.TAB", 1)
^INDEX TABLE
                            = ("INDEX.TAB", 2)
INSTRUMENT HOST ID
                            = "DAWN"
OBJECT
                             = HEADER
 HEADER TYPE
                             = "TEXT"
 DESCRIPTION
                             = "A header row containing a list of column
                                names."
 RECORDS
                             = 1
                             = 263
 BYTES
END OBJECT
                             = HEADER
                             = INDEX TABLE
OBJECT
 INTERCHANGE FORMAT
                             = ASCII
  INDEX TYPE
                             = SINGLE
  DESCRIPTION
                             = "INDEX.TAB lists all the data files on
                                 this volume. It starts on line two
                                because the first row has column headers"
  ROW BYTES
                             = 263
  ROWS
                              = 4149
  COLUMNS
                              = 8
  OBJECT
                              = COLUMN
   NAME
                             = DATA SET ID
   DESCRIPTION
                             = "A unique alphanumeric identifier for a data
                                 set."
   DATA TYPE
                             = CHARACTER
   START BYTE
                             = 2
                             = 38
   BYTES
  END OBJECT
                             = COLUMN
  OBJECT
                              = COLUMN
   NAME
                              = FILE SPECIFICATION NAME
```

```
DESCRIPTION
                            = "The full path and file name relative to the
                               root level of the archive volume."
                            = CHARACTER
  DATA TYPE
  START BYTE
                            = 43
  BYTES
                            = 82
END OBJECT
                            = COLUMN
OBJECT
                            = COLUMN
 NAME
                            = PRODUCT ID
  DESCRIPTION
                            = "A permanent, unique identifier assigned to
                               a data product. The PRODUCT ID must be unique
                               within its data set."
  DATA TYPE
                            = CHARACTER
  START BYTE
                            = 128
  BYTES
                            = 23
END OBJECT
                            = COLUMN
OBJECT
                            = COLUMN
 NAME
                            = VOLUME ID
 DESCRIPTION
                           = "A unique identifier for a data volume."
  DATA TYPE
                            = CHARACTER
                            = 154
 START BYTE
 BYTES
                            = 11
END OBJECT
                            = COLUMN
OBJECT
                            = COLUMN
 NAME
                            = PRODUCT CREATION TIME
 DESCRIPTION
                            = "The UTC system format time when a product
                               was created."
  DATA TYPE
                            = TIME
                            = 167
  START BYTE
  BYTES
                            = 23
END OBJECT
                            = COLUMN
OBJECT
                            = COLUMN
 NAME
                            = START TIME
                            = "The date and time of the beginning of an
  DESCRIPTION
                               event or observation (whether it be a
                               spacecraft, ground-based, or system event) in
                               UTC."
  DATA TYPE
                            = TIME
  START BYTE
                           = 191
  BYTES
                            = 23
END OBJECT
                            = COLUMN
OBJECT
                            = COLUMN
 NAME
                            = STOP TIME
                            = "The date and time of the end of an
  DESCRIPTION
                               observation or event (whether it be a
                               spacecraft, ground-based, or system event) in
                               UTC."
                            = TIME
  DATA TYPE
                           = 215
  START BYTE
                            = 23
  BYTES
```

```
END OBJECT
                             = COLUMN
  OBJECT
                             = COLUMN
   NAME
                             = IMAGE MID TIME
                              = "The time at which the exposure of the image
    DESCRIPTION
                                 was half way through its duration."
                             = TIME
    DATA TYPE
    START BYTE
                             = 239
    BYTES
                             = 23
  END OBJECT
                             = COLUMN
                           = INDEX TABLE
END OBJECT
END
```

Example Document Label

The following is an example detached label for the Dawn Science Plan document.

```
PDS VERSION ID
                       = PDS3
MISSION NAME
                      = "DAWN MISSION TO VESTA AND CERES"
INSTRUMENT_HOST_NAME = "DAWN"
INSTRUMENT_NAME
                       = "FRAMING CAMERA 2"
                       = "FC2"
INSTRUMENT ID
DATA SET ID
                       = {"DAWN-CAL-FC1-2-EDR-CALIB-IMAGES-V1.0",
                           "DAWN-CAL-FC2-2-EDR-CALIB-IMAGES-V1.0",
                           "DAWN-A-FC2-2-EDR-VESTA-IMAGES-V1.0",
                           "DAWN-A-FC2-3-RDR-VESTA-IMAGES-V1.0",
                           "DAWN-A-GRAND-2-EDR-VESTA-COUNTS-V1.0",
                           "DAWN-A-GRAND-3-RDR-VESTA-COUNTS-V1.0",
                           "DAWN-A-VIR-2-EDR-IR-VESTA-SPECTRA-V1.0",
                           "DAWN-A-VIR-2-EDR-VIS-VESTA-SPECTRA-V1.0",
                           "DAWN-A-VIR-3-RDR-IR-VESTA-SPECTRA-V1.0",
                           "DAWN-A-VIR-3-RDR-VIS-VESTA-SPECTRA-V1.0",
                           "DAWN-M-FC2-2-EDR-MARS-IMAGES-V1.0",
                           "DAWN-M-FC2-3-RDR-MARS-IMAGES-V1.0",
                           "DAWN-M-GRAND-2-EDR-MARS-COUNTS-V1.0",
                           "DAWN-M-GRAND-3-RDR-MARS-COUNTS-V1.0",
                           "DAWN-X-FC1-2-EDR-CRUISE-IMAGES-V1.0",
                           "DAWN-X-FC1-3-RDR-CRUISE-IMAGES-V1.0",
                           "DAWN-X-FC2-2-EDR-CRUISE-IMAGES-V1.0",
                           "DAWN-X-FC2-3-RDR-CRUISE-IMAGES-V1.0",
                           "DAWN-X-GRAND-2-EDR-CRUISE-COUNTS-V1.0",
                           "DAWN-X-VIR-2-EDR-IR-CRUISE-SPECTRA-V1.0",
                           "DAWN-X-VIR-2-EDR-VIS-CRUISE-SPECTRA-V1.0",
                           "DAWN-X-VIR-3-RDR-IR-CRUISE-SPECTRA-V1.0",
                           "DAWN-X-VIR-3-RDR-VIS-CRUISE-SPECTRA-V1.0"}
PRODUCT ID
                      = "DAWN SCIENCE PLAN"
                      = "DOCUMENT"
PRODUCT TYPE
RECORD TYPE
                       = STREAM
                        = "
DESCRIPTION
```

This document describes the plans for acquiring Dawn science data on the way to, and in orbit about, the two protoplanets 4 Vesta and 1 Ceres, that will be visited by the Dawn spacecraft. It represents the high level plan for Dawn mission science operations. An update to the Science Plan is developed prior to arrival at each body. This version

contains an as-flown update for all mission phases through the Vesta orbital phase."

```
^PDF DOCUMENT
                        = "DAWN SCIPLAN V4 4.PDF"
^HTML DOCUMENT
                        = "DAWN SCIPLAN V4 4.HTM"
^JPEG DOCUMENT
                        = {
                           "DAWN SCIPLAN V4 4 FIG2 1A.JPG",
                           "DAWN SCIPLAN V4 4 FIG2 1B.JPG",
                           "DAWN SCIPLAN V4 4 FIG4 10.JPG",
                           "DAWN SCIPLAN V4 4 FIG4 11.JPG",
                           "DAWN SCIPLAN V4 4 FIG4 12.JPG",
                           "DAWN SCIPLAN V4 4 FIG4 13.JPG",
                           "DAWN SCIPLAN V4 4 FIG4 14.JPG",
                           "DAWN SCIPLAN V4 4 FIG4 15.JPG",
                           "DAWN SCIPLAN V4 4 FIG4 16.JPG",
                           "DAWN SCIPLAN V4 4 FIG4 17.JPG",
                           "DAWN SCIPLAN V4 4 FIG4 18.JPG",
                           "DAWN SCIPLAN V4 4 FIG4 19.JPG",
                           "DAWN SCIPLAN V4 4 FIG4 1A.JPG",
                           "DAWN SCIPLAN V4 4 FIG4 1B.JPG",
                           "DAWN SCIPLAN V4 4 FIG4 20.JPG",
                           "DAWN SCIPLAN V4 4 FIG4 21.JPG",
                           "DAWN SCIPLAN V4 4 FIG4 22.JPG",
                           "DAWN SCIPLAN V4 4 FIG4 23.JPG",
                           "DAWN SCIPLAN V4 4 FIG4 24.JPG",
                           "DAWN SCIPLAN V4 4 FIG4 25.JPG",
                           "DAWN SCIPLAN V4 4 FIG4 26.JPG",
                           "DAWN SCIPLAN V4 4 FIG4 27.JPG",
                           "DAWN SCIPLAN V4 4 FIG4 28.JPG",
                           "DAWN SCIPLAN V4 4 FIG4 29.JPG",
                           "DAWN SCIPLAN V4 4 FIG4 3.JPG",
                           "DAWN SCIPLAN V4 4 FIG4 4.JPG",
                           "DAWN SCIPLAN V4 4 FIG4 5.JPG",
                           "DAWN SCIPLAN V4 4 FIG4 6.JPG",
                           "DAWN SCIPLAN V4 4 FIG4 7.JPG",
                           "DAWN SCIPLAN V4 4 FIG4 8.JPG",
                           "DAWN SCIPLAN V4 4 FIG4 9.JPG",
                           "DAWN SCIPLAN V4 4 FIG6A.JPG",
                           "DAWN SCIPLAN V4 4 FIG6B.JPG"}
                        = PDF DOCUMENT
OBJECT
  DOCUMENT NAME
                      = "DAWN SCIENCE PLAN"
  DOCUMENT TOPIC TYPE = "MISSION SCIENCE"
  PUBLICATION DATE
                      = 2013-03-26
  INTERCHANGE FORMAT = BINARY
  DOCUMENT FORMAT
                       = "ADOBE PDF"
  FILES
                        = 1
                       = "PDF-ADOBE-1.5"
  ENCODING TYPE
  DESCRIPTION
    PDF version of the Dawn Science Plan document."
                        = PDF DOCUMENT
END OBJECT
OBJECT
                        = HTML DOCUMENT
  DOCUMENT NAME
                        = "DAWN SCIENCE PLAN"
```

DOCUMENT TOPIC TYPE = "MISSION SCIENCE"

PUBLICATION_DATE = 2013-03-26 INTERCHANGE_FORMAT = ASCII

FILES = 1
DESCRIPTION = "

This document is an HTML version of the Dawn Science Plan document. This

version has been generated with minimal HTML markup to enhance its

readability in a text viewer."

END OBJECT = HTML DOCUMENT

OBJECT = JPEG DOCUMENT

DOCUMENT_NAME = "DAWN SCIENCE PLAN"

DOCUMENT_TOPIC_TYPE = "MISSION SCIENCE"

PUBLICATION_DATE = 2013-03-26
INTERCHANGE_FORMAT = BINARY
DOCUMENT_FORMAT = "JPG"
FILES = 33
ENCODING_TYPE = "JPEG"
DESCRIPTION = "

These are JPEG images of equations and figures appearing the the Dawn Science Plan document, and which are referenced by the HTML version of that document."

END OBJECT = JPEG DOCUMENT

END

Appendix B. Support staff and cognizant personnel

Here follows a list of the support staff and cognizant personnel associated with the archive generation and validation.

Name	Role	e-mail address
Maria Teresa Capria	VIR Data archiving responsible	mariateresa.capria@iaps.inaf.it
Eleonora Ammannito		eleonora.ammannito@iaps.inaf.it
Marco Giardino	VIR Data archiving	marco.giardino@iaps.inaf.it
Gianrico Filacchione	Calibration process	gianrico.filacchione@iaps.inaf.it
Sergio Fonte		sergio.fonte@iaps.inaf.it
Raffaella Noschese	EGSE	raffaella.noschese@iaps.inaf.it
Federico Tosi	Geometries	federico.tosi@iaps.inaf.it

Appendix C. Software that can be used to work with the data

Visualization of the VIR qubes

VIR qubes, both EDR and RDR, have a very simple format and can be visualized without difficulty with many codes. They are ISIS3_compliant. The VIR team is releasing the QubeReader, a Java code that can be downloaded from the website:

http://galactica.ifsi-roma.inaf.it/solarsystem/downloadsPage/VIRReader/virReader.php

On the same website usage information is available.

Tutorials on using ISIS and ENVI to open the VIR .QUB files are available in the DOCUMENT directory of each of the VIR archive volumes.